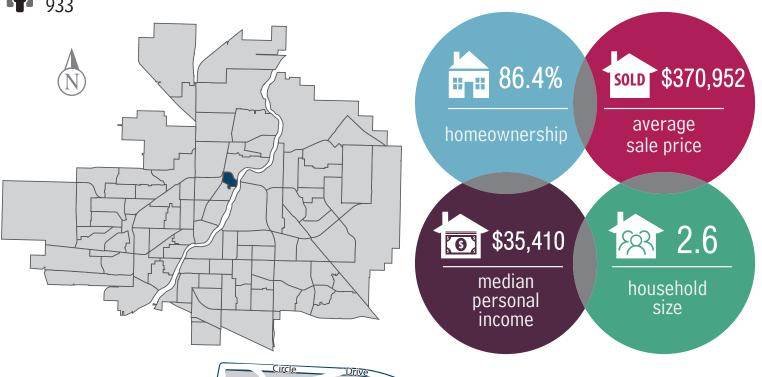
Richmond Heights

MUNICIPAL WARD 1

Population 933

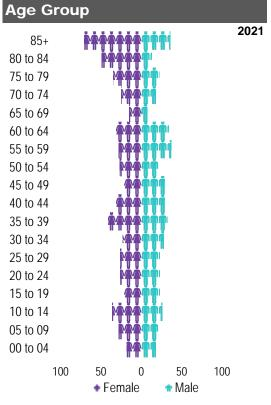
COMMUNITY QUICK FACTS





RICHMOND HEIGHTS

Source: eHealth Saskatchewan, 2021



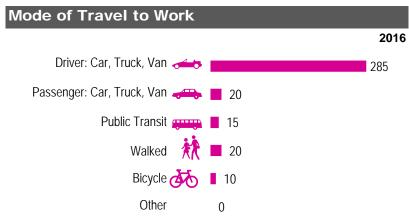
Source: eHealth Saskatchewan, 2021

Ethnic Diversity

* Higher number indicates greater diversity	2016
Richmond Heights	0.03
Saskatoon	0.45

Source: 2016 Census

Mother Tongue	
Top Languages	2016
English	710
German	30
Korean	15
Russian	10
Vietnamese	10



Source:	2016	Census	Long	Form
---------	------	--------	------	------

Registered Verilles		
	2019	2020
Total (LV & PV)	573	626
Per Person	0.5	0.6
Saskatoon Per Person	0.6	0.7

LV - light vehicles (commercial & private) PV - private passenger vehicle Source: SGI

Education Level	
	2016
No Certificate/diploma/degree	85
High school certificate or equivalent	185
Apprentice/trades certificate/diploma	45
College/CEGEP/non-university cert./dipl.	155
University diploma or degree	175

Source: 2016 Census Long Form

Postsecondary Enrolment			
	2018	2019	2020
Saskatchewan Polytechnic	8	11	7
University of Saskatchewan	21	21	22

Source: Saskatchewan Polytechnic Administrative Office and University of Saskatchewan Registrar's Office

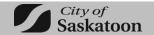
Enrolment by School

Penistered Vehicles

P- Saskatoon Public School S - Greater Saskatoon Catholic Schools

2018 2019 2020

No schools located in neighbourhood



Household Structure 2016 One-family households Multiple-family households Non-family households 70 Total lone-parent families 35 Total households Household size 2.6

Source: 2016 Census

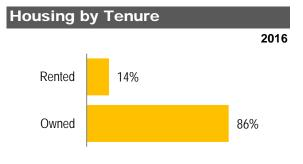
Age of Dwelling 2016 Before 1960 7% 1961-1980 92% 1981-1990 0% 1991-2000 0% 2001-2005 0% 2006-2010 0% 2011-2016 0%

Source: 2016 Census

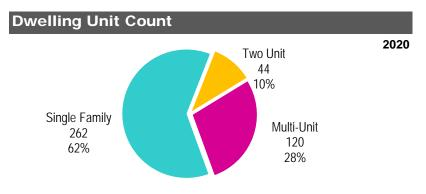
Housing Affordability		
Median Multiple	2019	2020
Saskatoon	4.11	3.98
Richmond Heights 4.09 4.29		4.29
Note: Median Multiple of 3.0 & under is rated as "affordable"		

Source: City of Saskatoon, Assessment & Taxation and RBC Economics Research

Housing Costs	
	2016
Average Owner's Major Payments	\$1,078
Average Gross Rent	\$1,290
Source: 2016 Census	



Source: 2016 Census



Total Dwellings 426

Neighbourhood Area 47.4 hectares 117.0 acres

Dwelling Units per Area 9.0 per hectare 3.6 per acre

Source: City of Saskatoon, Planning & Development

Real Estate Sales			
2020	No. of Sales	Average Price	
Condo Townhouse	0	\$ -	
High Rise Apt Condo	0	\$ -	
Low Rise Apt Condo	0	\$ -	
Semi-detached	1	\$ 420,000	
Semi-detached - two titles	0	\$ -	
Single Family Dwelling	14	\$ 367,449	

Source: City of Saskatoon, Assessment & Taxation

Park Space		
2021	Hectares	Acres
Total Park Area	9.9	24.6
Population per Park Area	99.9	40.4

Park Type: N - Neighbourhood D - District MD - Multi-district SU- Special Use I - Industrial

GD Archibald Memorial	D	4.0	10.0
GD Archibald North	N	3.4	8.4
GD Archibald West	N	1.1	2.6
Meewasin	SU	1.4	3.5

Source: City of Saskatoon, Planning & Development

RICHMOND HEIGHTS

Voter ⁻	Furn-out	(%)
Provincial	2007	77%
Federal	2008	57%
Civic	2009	37%
Federal	2011	54%
Provincial	2011	71%
Civic	2012	33%
Federal	2015	72%
Provincial	2016	55%
Civic	2016	36%
Federal	2019	70%
Provincial	2020	64%
Civic	2020	30%

Source: City of Saskatoon, City Clerk's office; Elections Saskatchewan; and Elections Canada

Licensed Home-Based Businesses		
	2019	2020
Saskatoon	4958	5280
Richmond Heights	15	15

Source: City of Saskatoon, Business License Program

Labour Force		
		2019
	Richmond Heights	Saskatoon
Labour Force Participation Rate	54.8%	70.1%
Economic Dependency Ratio	29.4%	17.3%
Median Total Income (personal)	\$35,410	\$40,670
Provincial Index of Median Income (base=100)	90.40	103.90
Canadian Index of Median Income (base=100)	93.90	107.80

Source: Statistics Canada, Income Statistics Division, T1 Family File (T1FF) based on the final tax file, 2019

