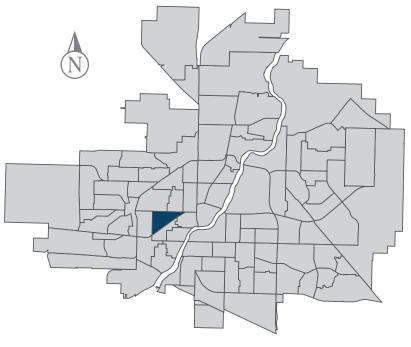
Pleasant Hill

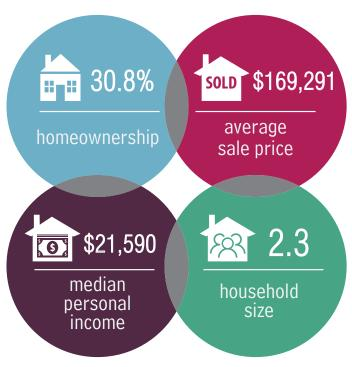
MUNICIPAL WARD 2



Population 4,820



COMMUNITY QUICK FACTS





PLEASANT HILL

5233 5216 5158 **POPULATION** 4820 2018 2019 2020 2021 Source: eHealth Saskatchewan, 2021



Source: eHealth Saskatchewan, 2021

Ethnic Diversity

* Higher number indicates greater diversity	2016
Pleasant Hill	0.91
Saskatoon	0.45

Source: 2016 Census

Mother Longue	
Top Languages	2016
English	2620
Tagalog (Pilipino, Filipino)	195
Bengali	175
Ukrainian	75
Urdu	65
Cree, n.o.s	60

Mode of Travel to Work

Driver: Car, Truck, Van Passenger: Car, Truck, Van Public Transit _____ Walked

2016

Bicycle 15 Other

Source: 2016 Census Long Form

10

Registered Vehicles

	2019	2020
Total (LV & PV)	1303	1444
Per Person	0.2	0.3
Saskatoon Per Person	0.6	0.7

LV - light vehicles (commercial & private) PV - private passenger vehicle Source: SGI

Education Level

	2016
No Certificate/diploma/degree	890
High school certificate or equivalent	840
Apprentice/trades certificate/diploma	305
College/CEGEP/non-university cert./dipl.	375
University diploma or degree	380

Source: 2016 Census Long Form

Postsecondary Enrolment

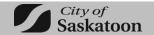
	2018	2019	2020
Saskatchewan Polytechnic	66	75	24
University of Saskatchewan	38	45	48

Source: Saskatchewan Polytechnic Administrative Office and University of Saskatchewan Registrar's Office

Enrolment by School

P- Saskatoon Public School	S - Greater Saskatoon Catholic Scho		
	2018	2019	2020
Pleasant Hill School (p)	147	99	141
St. Mary School (s)	347	339	298

Source: Saskatoon Public School Division & Greater Saskatoon Catholic Schools



Household Structure 2016 One-family households Multiple-family households Non-family households 770 Total lone-parent families 385 Total households Household size 2.3

Source: 2016 Census

Age of Dwelling 2016 Before 1960 36% 1961-1980 32% 1981-1990 12% 1991-2000 6% 1% 2001-2005 2006-2010 8% 2011-2016 6%

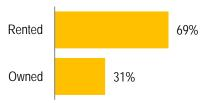
Source: 2016 Census

Housing Affordability		
Median Multiple	2019	2020
Saskatoon	4.11	3.98
Pleasant Hill	2.03	2.05
Note: Median Multiple of 3.0 & under is rate	d as "affordable"	

Source: City of Saskatoon, Assessment & Taxation and RBC Economics Research

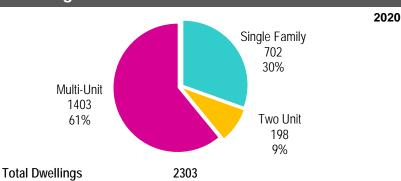
Housing Costs	
	2016
Average Owner's Major Payments	\$976
Average Gross Rent	\$891
Source: 2016 Census	

Housing by Tenure 2016



Source: 2016 Census

Dwelling Unit Count



Neighbourhood Area 116.6 hectares 288.2 acres

Dwelling Units per Area 19.7 per hectare 8.0 per acre

Source: City of Saskatoon, Planning & Development

Real Estate Sales			
2020	No. of Sales	Avera	ge Price
Condo Townhouse	1	\$	170,000
High Rise Apt Condo	6	\$	37,833
Low Rise Apt Condo	0	\$	-
Semi-detached	2	\$	510,000
Semi-detached - two titles	6	\$	276,667
Single Family Dwelling	66	\$	161,145

Source: City of Saskatoon, Assessment & Taxation

Park Space		
2021	Hectares	Acres
Total Park Area	9.0	22.3
Population per Park Area	535.3	216.6

Park Type: N - Neighbourhood D - District MD - Multi-district SU- Special Use I - Industrial

N	0.6	1.4
N	5.2	12.9
N	0.6	1.5
N	1.1	2.6
N	1.2	2.9
N	0.4	0.9
	N N N	N 5.2 N 0.6 N 1.1 N 1.2

Source: City of Saskatoon, Planning & Development

PLEASANT HILL

Voter '	Turn-out	(%)
Provincial	2007	60%
Federal	2008	32%
Civic	2009	11%
Federal	2011	37%
Provincial	2011	50%
Civic	2012	10%
Federal	2015	49%
Provincial	2016	18%
Civic	2016	12%
Federal	2019	44%
Provincial	2020	33%
Civic	2020	14%

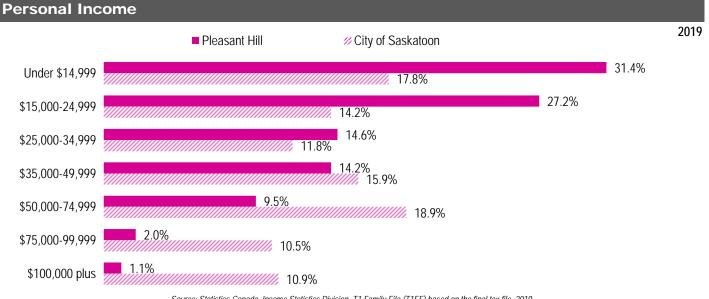
Source: City of Saskatoon, City Clerk's office; Elections Saskatchewan; and Elections Canada

Licensed Home-Based Businesses				
	2019	2020		
Saskatoon	4958	5280		
Pleasant Hill	39	36		

Source: City of Saskatoon, Business License Program

	2019
Pleasant Hill	Saskatoon
43.0%	70.1%
80.5%	17.3%
\$21,590	\$40,670
55.10	103.90
57.30	107.80
	43.0% 80.5% \$21,590 55.10

Source: Statistics Canada, Income Statistics Division, T1 Family File (T1FF) based on the final tax file, 2019



Source: Statistics Canada, Income Statistics Division, T1 Family File (T1FF) based on the final tax file, 2019

