
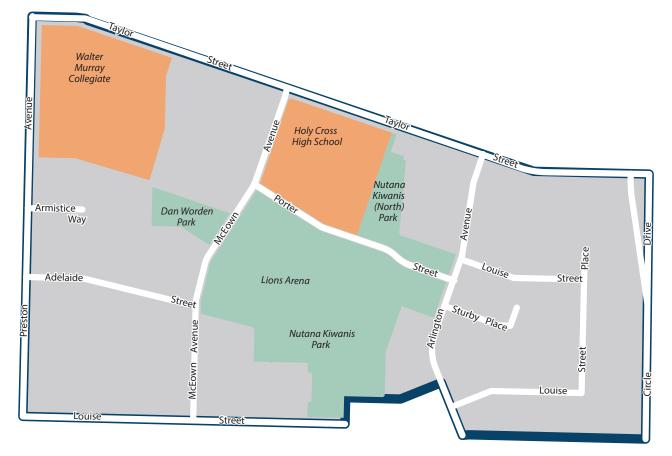
Nutana Urban Centre

MUNICIPAL WARD 9

Population 2,974

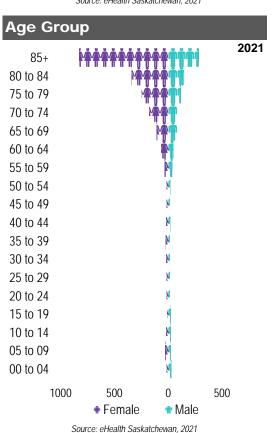
COMMUNITY QUICK FACTS





NUTANA URBAN CENTRE

3087 3080 3057 2974 2018 2019 2020 2021 Source: eHealth Saskatchewan, 2021



Ethnic Diversity

2016
0.20
0.45

Source: 2016 Census

Mother Longue	
Top Languages	2016
English	1700
Ukrainian	225
German	140
French	120
Urdu	50
Hungarian	30

Passenger: Car, Truck, Van Public Transit Walked Bicycle Other Other

Source: 2016 Census Long Form

Registered Vehicles		
	2019	2020
Total (LV & PV)	1311	1355
Per Person	0.4	0.4
Saskatoon Per Person	0.6	0.7

Source: SGI

Education Level	
	2016
No Certificate/diploma/degree	830
High school certificate or equivalent	545
Apprentice/trades certificate/diploma	200
College/CEGEP/non-university cert./dipl.	410
University diploma or degree	355

 Postsecondary Enrolment

 2018
 2019
 2020

 Saskatchewan Polytechnic
 18
 16
 10

 University of Saskatchewan
 20
 19
 19

Source: 2016 Census Long Form

Source: Saskatchewan Polytechnic Administrative Office and University of Saskatchewan Registrar's Office

Enrolment by School	
P- Saskatoon Public School	

LV - light vehicles (commercial & private) PV - private passenger vehicle

	2018	2019	2020
Holy Cross High School (s)	1264	1268	1302
Walter Murray Collegiate (p)	1212	1186	1211

S - Greater Saskatoon Catholic Schools

Source: Saskatoon Public School Division & Greater Saskatoon Catholic Schools

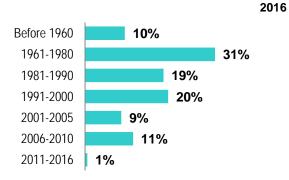


10.7 per acre

Household Structure 2016 One-family households 465 Multiple-family households 10 Non-family households 1310 Total lone-parent families 55 Total households 1785 Household size 1.4

Source: 2016 Census

Age of Dwelling



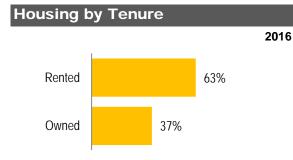
Source: 2016 Census

Housing Affordability		
Median Multiple	2019	2020
Saskatoon	4.11	3.98
Nutana Urban Centre 3.04 3.0		3.00
Note: Median Multiple of 3.0 & under is rated as "affordable"		

Source: City of Saskatoon, Assessment & Taxation and RBC Economics Research

Housing Costs	
	2016
Average Owner's Major Payments	\$862
Average Gross Rent	\$851

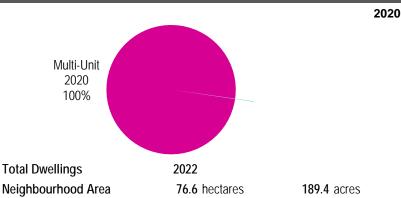
Source: 2016 Census



Source: 2016 Census

Dwelling Unit Count

Dwelling Units per Area



Source: City of Saskatoon, Planning & Development

26.4 per hectare

Real Estate Sales			
2020	No. of Sales	Avera	ge Price
Condo Townhouse	0	\$	-
High Rise Apt Condo	5	\$	277,675
Low Rise Apt Condo	44	\$	236,618
Semi-detached	0	\$	-
Semi-detached - two titles	0	\$	-
Single Family Dwelling	0	\$	-

Source: City of Saskatoon, Assessment & Taxation

Park Space		
2021	Hectares	Acres
Total Park Area	13.5	33.4
Population per Park Area	219.9	89.0

Park Type: N - Neighbourhood D - District MD - Multi-district SU- Special Use I - Industrial

Dan Worden	MD	0.9	2.3
Nutana Kiwanis	D	11.0	27.1
Nutana Kiwanis North	D	1.6	4.0

Source: City of Saskatoon, Planning & Development

NUTANA URBAN CENTRE

Voter T	urn-ou	t (%)
Provincial	2007	78%
Federal	2008	66%
Civic	2009	13%
Federal	2011	63%
Provincial	2011	70%
Civic	2012	13%
Federal	2015	78%
Provincial	2016	54%
Civic	2016	12%
Federal	2019	81%
Provincial	2020	74%
Civic	2020	22%

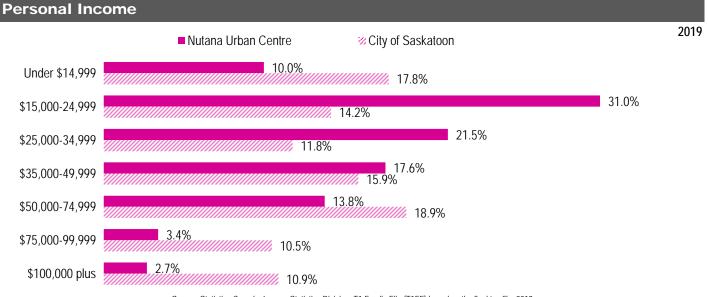
Source: City of Saskatoon, City Clerk's office; Elections Saskatchewan; and Elections Canada

Licensed Home-Based Businesses			
	2019	2020	
Saskatoon	4958	5280	
Nutana Urban Centre	10	9	

Source: City of Saskatoon, Business License Program

Labour Force			
		2019	
	Nutana Urban Centre	Saskatoon	
Labour Force Participation Rate	18.3%	70.1%	
Economic Dependency Ratio	418.0%	17.3%	
Median Total Income (personal)	\$28,500	\$40,670	
Provincial Index of Median Income (base=100	72.80	103.90	
Canadian Index of Median Income (base=100	75.60	107.80	

Source: Statistics Canada, Income Statistics Division, T1 Family File (T1FF) based on the final tax file, 2019



Source: Statistics Canada, Income Statistics Division, T1 Family File (T1FF) based on the final tax file, 2019

