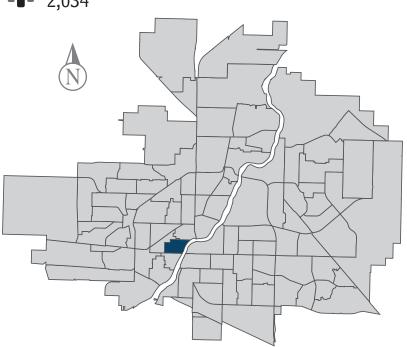
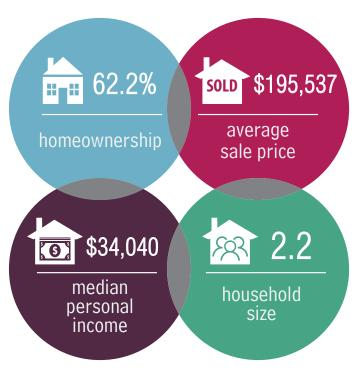
King George

MUNICIPAL WARD 2

Population 2,034



COMMUNITY QUICK FACTS

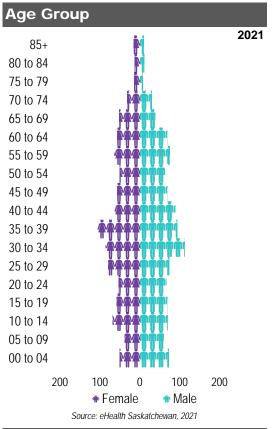




KING GEORGE

2062 2049 2041 2034 2034 2038 2019 2020 2021

Source: eHealth Saskatchewan, 2021



Ethnic Diversity

| 2016 |
|------|
| 0.25 |
| 0.45 |
| |

Source: 2016 Census

| Mother rongue | |
|---------------|------|
| Top Languages | 2016 |
| English | 1455 |
| Urdu | 50 |
| French | 40 |
| German | 30 |
| Cantonese | 25 |

Mode of Travel to Work 2016 Driver: Car, Truck, Van 620 Passenger: Car, Truck, Van 75 Public Transit 70 Walked 15

Source: 2016 Census Long Form

15

Bicycle

Other

| Registered Vehicles | | |
|----------------------|------|------|
| | 2019 | 2020 |
| Total (LV & PV) | 1134 | 1199 |
| Per Person | 0.6 | 0.6 |
| Saskatoon Per Person | 0.6 | 0.7 |

LV - light vehicles (commercial & private) PV - private passenger vehicle Source: SGI

| Education Level | |
|--|------|
| | 2016 |
| No Certificate/diploma/degree | 340 |
| High school certificate or equivalent | 500 |
| Apprentice/trades certificate/diploma | 130 |
| College/CEGEP/non-university cert./dipl. | 250 |
| University diploma or degree | 240 |

| Postsecondary Enrolment | | | | |
|----------------------------|------|------|------|--|
| | 2018 | 2019 | 2020 | |
| Saskatchewan Polytechnic | 17 | 18 | 18 | |
| University of Saskatchewan | 24 | 36 | 46 | |

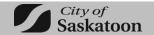
Source: 2016 Census Long Form

Source: Saskatchewan Polytechnic Administrative Office and University of Saskatchewan Registrar's Office

| Enrolment | by School |
|-----------|-----------|
|-----------|-----------|

| P- Saskatoon Public School | S - Greater Saskatoon Catholic Schools | | | |
|----------------------------|--|------|------|--|
| | 2018 | 2019 | 2020 | |
| King George School (p) | 121 | 120 | 118 | |

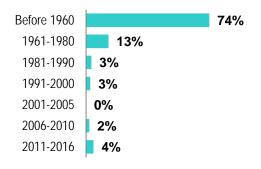
Source: Saskatoon Public School Division & Greater Saskatoon Catholic Schools



Household Structure 2016 One-family households 355 Multiple-family households 30 Non-family households 395 Total lone-parent families 130 Total households 780 Household size 2.2

Source: 2016 Census

Age of Dwelling

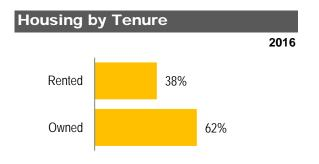


Source: 2016 Census

| Housing Affordabilit | у | |
|---|------|------|
| Median Multiple | 2019 | 2020 |
| Saskatoon | 4.11 | 3.98 |
| King George | 2.41 | 2.15 |
| Note: Median Multiple of 3.0 & under is rated as "affordable" | | |

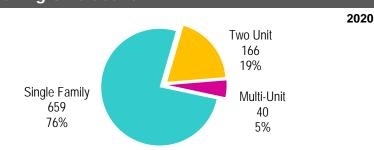
Source: City of Saskatoon, Assessment & Taxation and RBC Economics Research

| Housing Costs | |
|--------------------------------|---------|
| | 2016 |
| Average Owner's Major Payments | \$922 |
| Average Gross Rent | \$1,101 |
| Source: 2016 Census | |



Source: 2016 Census

Dwelling Unit Count



| Total Dwellings | 865 | |
|-------------------------|------------------|--------------------|
| Neighbourhood Area | 82.8 hectares | 204.6 acres |
| Dwelling Units per Area | 10.4 per hectare | 4.2 per acre |

Source: City of Saskatoon, Planning & Development

| Real Estate Sales | | | |
|----------------------------|--------------|-------------|-----|
| 2020 | No. of Sales | Average Pri | ice |
| Condo Townhouse | 2 | \$ 173,5 | 00 |
| High Rise Apt Condo | 0 | \$ - | |
| Low Rise Apt Condo | 0 | \$ - | |
| Semi-detached | 0 | \$ - | |
| Semi-detached - two titles | 1 | \$ 335,0 | 00 |
| Single Family Dwelling | 50 | \$ 193,6 | 29 |

Source: City of Saskatoon, Assessment & Taxation

| Park Space | | |
|--------------------------|----------|-------|
| 2021 | Hectares | Acres |
| Total Park Area | 16.5 | 40.7 |
| Population per Park Area | 123.6 | 50.0 |

Park Type: N - Neighbourhood D - District MD - Multi-district SU- Special Use I - Industrial

| St Andrews | N | 0.9 | 2.3 |
|------------|----|------|------|
| Victoria | SU | 15.5 | 38.4 |

Source: City of Saskatoon, Planning & Development

KING GEORGE

| Voter T | urn-ou | t (%) |
|------------|--------|-------|
| Provincial | 2007 | 62% |
| Federal | 2008 | 44% |
| Civic | 2009 | 23% |
| Federal | 2011 | 47% |
| Provincial | 2011 | 62% |
| Civic | 2012 | 24% |
| Federal | 2015 | 57% |
| Provincial | 2016 | 34% |
| Civic | 2016 | 28% |
| Federal | 2019 | 60% |
| Provincial | 2020 | 44% |
| Civic | 2020 | 23% |

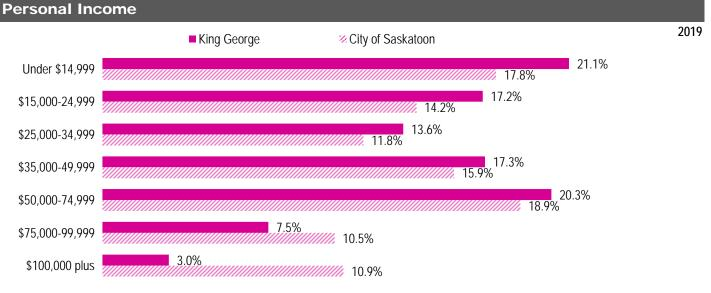
Source: City of Saskatoon, City Clerk's office; Elections Saskatchewan; and Elections Canada

| Licensed Home-Based Businesses | | | | |
|--------------------------------|------|------|--|--|
| | 2019 | 2020 | | |
| Saskatoon | 4958 | 5280 | | |
| King George | 43 | 47 | | |

Source: City of Saskatoon, Business License Program

| Labour Force | | |
|--|-------------|-----------|
| | | 2019 |
| | King George | Saskatoon |
| Labour Force Participation Rate | 62.3% | 70.1% |
| Economic Dependency Ratio | 29.9% | 17.3% |
| Median Total Income (personal) | \$34,040 | \$40,670 |
| Provincial Index of Median Income (base=100) | 86.90 | 103.90 |
| Canadian Index of Median Income (base=100) | 90.30 | 107.80 |

Source: Statistics Canada, Income Statistics Division, T1 Family File (T1FF) based on the final tax file, 2019



Source: Statistics Canada, Income Statistics Division, T1 Family File (T1FF) based on the final tax file, 2019

