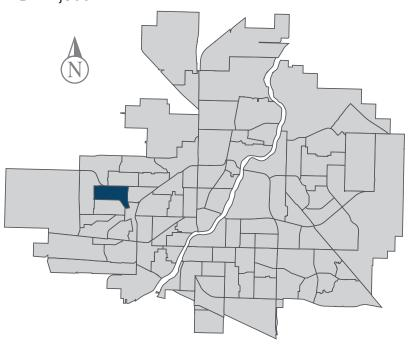
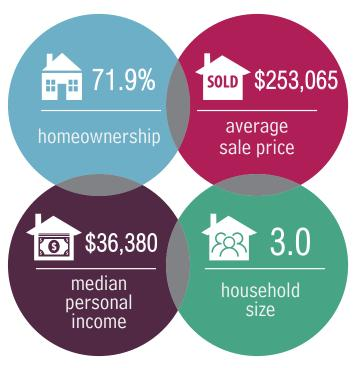
Confederation Park

MUNICIPAL WARD 3

Population 7,086



COMMUNITY QUICK FACTS



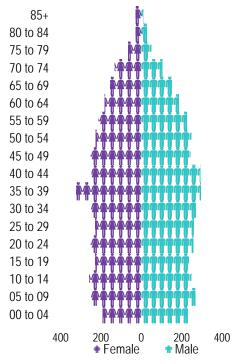


CONFEDERATION PARK

7347 7317 **POPULATION** 7294 7086 2019 2021 2018 2020 Source: eHealth Saskatchewan, 2021

Age Group

2021



Source: eHealth Saskatchewan, 2021

Ethnic Diversity

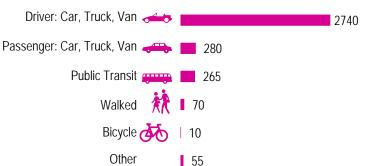
* Higher number indicates greater diversity	2016
Confederation Park	1.21
Saskatoon	0.45

Source: 2016 Census

Mother Tongue	
Top Languages	2016
English	4835
Tagalog (Pilipino, Filipino)	775
Urdu	110
Vietnamese	105
Punjabi (Panjabi)	85
Ukrainian	80

Mode of Travel to Work

2016



Source: 2016 Census Long Form

Registered Vehicles			
	2019	2020	
Total (LV & PV)	3841	4080	
Per Person	0.5	0.6	
Saskatoon Per Person	0.6	0.7	

LV - light vehicles (commercial & private) PV - private passenger vehicle Source: SGI

Education Level	
	2016
No Certificate/diploma/degree	1115
High school certificate or equivalent	1720
Apprentice/trades certificate/diploma	560
College/CEGEP/non-university cert./dipl.	915
University diploma or degree	855

Source: 2016 Census Long Form

Postsecondary Enrolment			
	2018	2019	2020
Saskatchewan Polytechnic	116	135	78
University of Saskatchewan	139	137	142

Source: Saskatchewan Polytechnic Administrative Office and University of Saskatchewan Registrar's Office

Enrolment by School

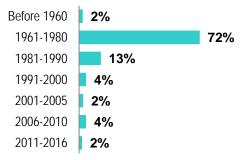
P- Saskatoon Public School	S - Greater Saskatoon Catholic Schools		
	2018	2019	2020
Bishop Roborecki School (s)	389	355	330
wâhkôhtowin School (p)	519	505	459

Source: Saskatoon Public School Division & Greater Saskatoon Catholic Schools



Household Structure 2016 One-family households 1690 Multiple-family households 90 Non-family households 490 Total lone-parent families 435 Total households 2265 Household size 3

Age of Dwelling 2016

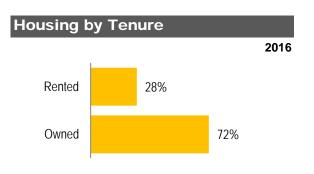


Source: 2016 Census

Housing Affordability		
Median Multiple	2019	2020
Saskatoon	4.11	3.98
Confederation Park	3.11	3.13
Note: Median Multiple of 3.0 & under is rated as "affordable"		

Source: City of Saskatoon, Assessment & Taxation and RBC Economics Research

Housing Costs	
	2016
Average Owner's Major Payments	\$1,252
Average Gross Rent	\$1,067
Source: 2016 Census	



Source: 2016 Census

Single Family 1761 75%

Neighbourhood Area157.7 hectares389.8 acresDwelling Units per Area14.9 per hectare6.0 per acre

2355

Total Dwellings

Source: City of Saskatoon, Planning & Development

Real Estate Sales			
2020	No. of Sales	Avera	ge Price
Condo Townhouse	3	\$	211,167
High Rise Apt Condo	0	\$	-
Low Rise Apt Condo	1	\$	72,500
Semi-detached	0	\$	-
Semi-detached - two titles	0	\$	-
Single Family Dwelling	87	\$	256,586

Source: City of Saskatoon, Assessment & Taxation

Park Space		
2021	Hectares	Acres
Total Park Area	16.4	40.5
Population per Park Area	432.8	175.1

Park Type: N - Neighbourhood D - District MD - Multi-district SU- Special Use I - Industrial

Parc Canada D 16.4 40.5

Source: City of Saskatoon, Planning & Development

CONFEDERATION PARK

Voter ⁻	Turn-out	(%)
Provincial	2007	63%
Federal	2008	43%
Civic	2009	19%
Federal	2011	47%
Provincial	2011	49%
Civic	2012	20%
Federal	2015	65%
Provincial	2016	32%
Civic	2016	22%
Federal	2019	63%
Provincial	2020	45%
Civic	2020	18%

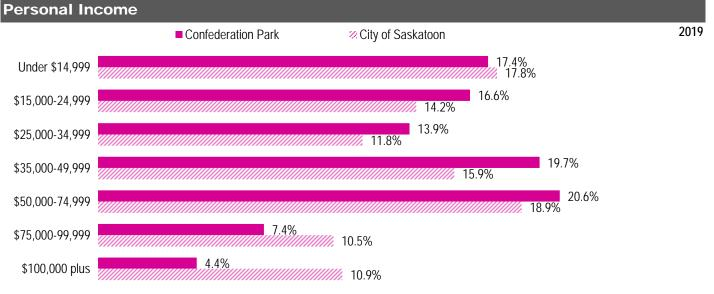
Source: City of Saskatoon, City Clerk's office; Elections Saskatchewan; and Elections Canada

Licensed Home-Based Businesses			
	2019	2020	
Saskatoon	4958	5280	
Confederation Park	93	108	

Source: City of Saskatoon, Business License Program

Labour Force		
		2019
	Confederation Park	Saskatoon
Labour Force Participation Rate	72.0%	70.1%
Economic Dependency Ratio	20.6%	17.3%
Median Total Income (personal)	\$36,380	\$40,670
Provincial Index of Median Income (base=100)	92.90	103.90
Canadian Index of Median Income (base=100)	96.50	107.80

Source: Statistics Canada, Income Statistics Division, T1 Family File (T1FF) based on the final tax file, 2019



Source: Statistics Canada, Income Statistics Division, T1 Family File (T1FF) based on the final tax file, 2019

