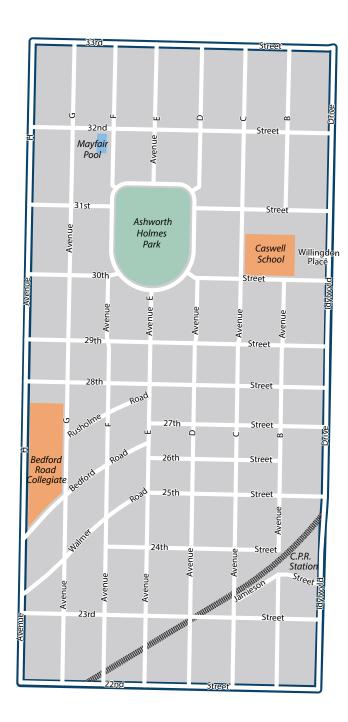
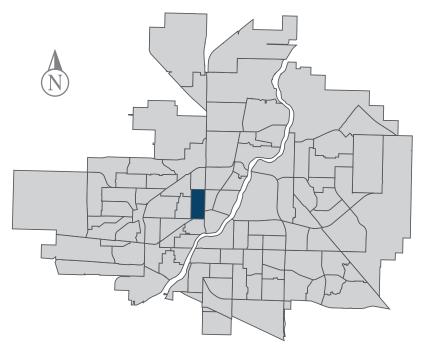
# Caswell Hill


# **MUNICIPAL WARD 2**







# **COMMUNITY QUICK FACTS**

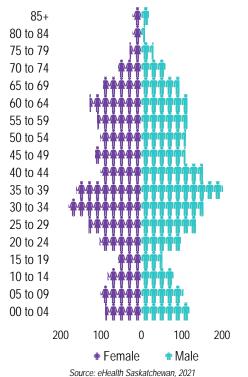


# **CASWELL HILL**

# NOLLY 3585 3679 3674 3430 3430 2018 2019 2020 2021 Source: eHealth Saskatchewan, 2021

### Age Group

2021



## **Ethnic Diversity**

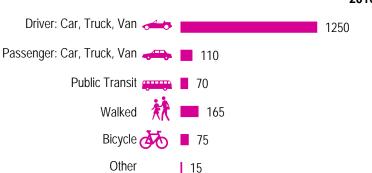
* Higher number indicates greater diversity	2016
Caswell Hill	0.33
Saskatoon	0.45

Source: 2016 Census

Mother Longue	
Top Languages	2016
English	2950
French	65
Tagalog (Pilipino, Filipino)	55
German	45
Cree nos	25

### Mode of Travel to Work

2016



Source: 2016 Census Long Form

Registered Vehicles		
	2019	2020
Total (LV & PV)	1886	1995
Per Person	0.5	0.5
Saskatoon Per Person	0.6	0.7

LV - light vehicles (commercial & private) PV - private passenger vehicle Source: SGI

Education Level	
	2016
No Certificate/diploma/degree	525
High school certificate or equivalent	755
Apprentice/trades certificate/diploma	130
College/CEGEP/non-university cert./dipl.	470
University diploma or degree	890

Source: 2016 Census Long Form

Postsecondary Enrolment			
	2018	2019	2020
Saskatchewan Polytechnic	131	156	65
University of Saskatchewan	78	82	95

Source: Saskatchewan Polytechnic Administrative Office and University of Saskatchewan Registrar's Office

## **Enrolment by School**

P- Saskatoon Public School	S - Greater Saskatoon Catholic Schools		
	2018	2019	2020
Bedford Road Collegiate (p)	587	535	585
Caswell School (p)	265	218	218



# Household Structure 2016 One-family households Multiple-family households Non-family households Total lone-parent families Total households Household size 2016 Structure 2017 Structure

Source: 2016 Census

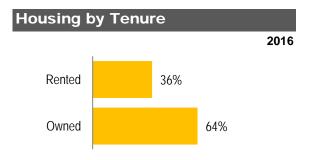
### Age of Dwelling 2016 Before 1960 76% 1961-1980 15% 4% 1981-1990 1991-2000 2% 2001-2005 1% 2006-2010 1% 2011-2016 1%

Source: 2016 Census

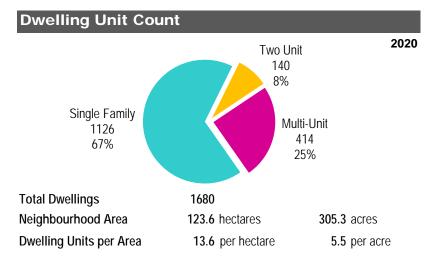
Housing Affordability			
Median Multiple	2019	2020	
Saskatoon	4.11	3.98	
Caswell Hill	2.84	2.78	
Note: Median Multiple of 3.0 & under is rated as "affordable"			

Source: City of Saskatoon, Assessment & Taxation and RBC Economics Research

<b>Housing Costs</b>	
	2016
Average Owner's Major Payments	\$1,168
Average Gross Rent	\$1,088
Source: 2016 Census	



Source: 2016 Census



Source: City of Saskatoon, Planning & Development

Real Estate Sales			
2020	No. of Sales	Avera	ge Price
Condo Townhouse	0	\$	-
High Rise Apt Condo	1	\$	320,000
Low Rise Apt Condo	1	\$	50,000
Semi-detached	1	\$	470,000
Semi-detached - two titles	0	\$	-
Single Family Dwelling	95	\$	232,632

Source: City of Saskatoon, Assessment & Taxation

Park Space		
2021	Hectares	Acres
Total Park Area	4.3	10.5
Population per Park Area	806.1	326.2

Park Type: N - Neighbourhood D - District MD - Multi-district SU- Special Use I - Industrial

Ashworth Holmes N 4.3 10.5

Source: City of Saskatoon, Planning & Development

# **CASWELL HILL**

Voter '	Turn-out (	<b>(%)</b>
Provincial	2007	69%
Federal	2008	50%
Civic	2009	25%
Federal	2011	54%
Provincial	2011	58%
Civic	2012	27%
Federal	2015	66%
Provincial	2016	37%
Civic	2016	34%
Federal	2019	59%
Provincial	2020	46%
Civic	2020	25%

Source: City of Saskatoon, City Clerk's office; Elections Saskatchewan; and Elections Canada

Licensed Home-Based Businesses			
	2019	2020	
Saskatoon	4958	5280	
Caswell Hill	87	92	

Source: City of Saskatoon, Business License Program		
Labour Force		
		2019
	Caswell Hill	Saskatoon
Labour Force Participation Rate	67.4%	70.1%
Economic Dependency Ratio	23.0%	17.3%
Median Total Income (personal)	\$35,170	\$40,670
Provincial Index of Median Income (base=10	<b>0)</b> 89.80	103.90
Canadian Index of Median Income (base=100	93.30	107.80

Source: Statistics Canada, Income Statistics Division, T1 Family File (T1FF) based on the final tax file, 2019

