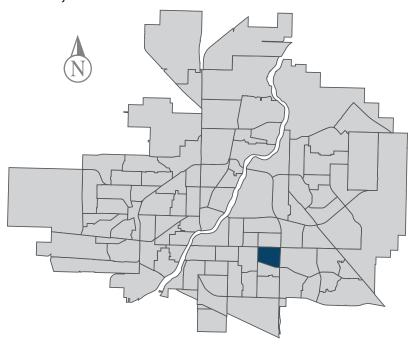
Brevoort Park

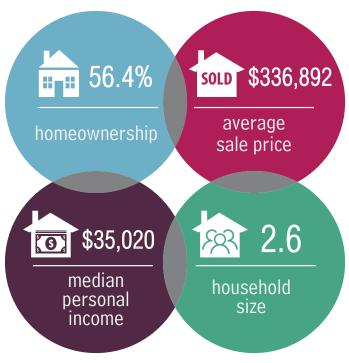
MUNICIPAL WARD 6

įį;

Population 3,901

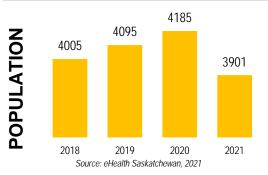


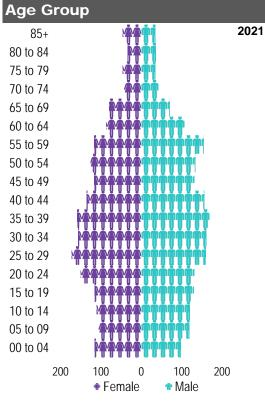
COMMUNITY QUICK FACTS





BREVOORT PARK





Source: eHealth Saskatchewan, 2021

Ethnic Diversity

Higher number indicates greater diversity	2016
Brevoort Park	0.55
Saskatoon	0.45

Source: 2016 Census

Mother Tongue	
Top Languages	2016
English	2530
Mandarin	220
Tagalog (Pilipino, Filipino)	115
Gujarati	65
Ukrainian	55
Urdu	50
Arabic	50

Source: 2016 Census

Mode of Travel to Work

Driver: Car, Truck, Van 1175

Passenger: Car, Truck, Van 110

2016

Source: SGI

Public Transit 110

Walked 160

Bicycle 15

Other

LV - light vehicles (commercial & private) PV - private passenger vehicle

Source: 2016 Census Long Form

40

Registered Vehicles 2019 2020 Total (LV & PV) 2207 2343 Per Person 0.5 0.6 Saskatoon Per Person 0.6 0.7

Education Level2016No Certificate/diploma/degree455High school certificate or equivalent825Apprentice/trades certificate/diploma205College/CEGEP/non-university cert./dipl.450University diploma or degree945

Postsecondary Enrolment				
	2018	2019	2020	
Saskatchewan Polytechnic	74	78	68	
University of Saskatchewan	258	276	290	

Source: 2016 Census Long Form

Source: Saskatchewan Polytechnic Administrative Office and University of Saskatchewan Registrar's Office

Enrolment by School

 P- Saskatoon Public School
 S - Greater Saskatoon Catholic Schools

 2018
 2019
 2020

 Brevoort Park School (p)
 245
 234
 221

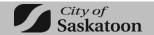
534

564

548

Source: Saskatoon Public School Division & Greater Saskatoon Catholic Schools

École St. Matthew (s)



Household Structure 2016 One-family households Multiple-family households Non-family households Total lone-parent families Total households Household size 2016 Structure 35 Total households 135 Total households 1365 Household size 2.6

Source: 2016 Census

Age of Dwelling 2016 Before 1960 11% 1961-1980 77% 7% 1981-1990 1991-2000 3% 2001-2005 1% 2006-2010 1% 2011-2016 1%

Source: 2016 Census

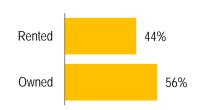
Housing Affordability		
Median Multiple	2019	2020
Saskatoon	4.11	3.98
Brevoort Park	4.17	4.21
Note: Median Multiple of 3.0 & under is rated as "affordable"		

Source: City of Saskatoon, Assessment & Taxation and RBC Economics Research

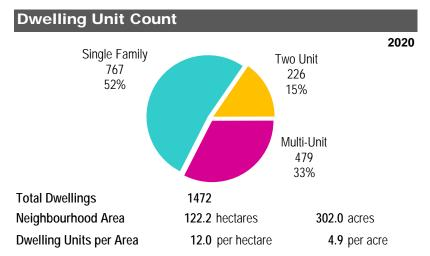
Housing Costs	
	2016
Average Owner's Major Payments	\$1,237
Average Gross Rent	\$1,048
Source: 2016 Census	

2016

Housing by Tenure



Source: 2016 Census



Source: City of Saskatoon, Planning & Development

Real Estate Sales			
2020	No. of Sales	Avera	ge Price
Condo Townhouse	0	\$	-
High Rise Apt Condo	0	\$	-
Low Rise Apt Condo	4	\$	132,000
Semi-detached	2	\$	394,995
Semi-detached - two titles	0	\$	-
Single Family Dwelling	44	\$	352,878

Source: City of Saskatoon, Assessment & Taxation

Park Space		
2021	Hectares	Acres
Total Park Area	7.8	19.3
Population per Park Area	500.6	202.6

Park Type: N - Neighbourhood D - District MD - Multi-district SU- Special Use I - Industrial

Brevoort Park North	N	6.3	15.6
Brevoort Park South	D	1.5	3.6

Source: City of Saskatoon, Planning & Development

BREVOORT PARK

Turn-out (%)
2007	71%
2008	54%
2009	32%
2011	55%
2011	57%
2012	32%
2015	67%
2016	37%
2016	29%
2019	69%
2020	63%
2020	31%
	2007 2008 2009 2011 2011 2012 2015 2016 2016 2019 2020

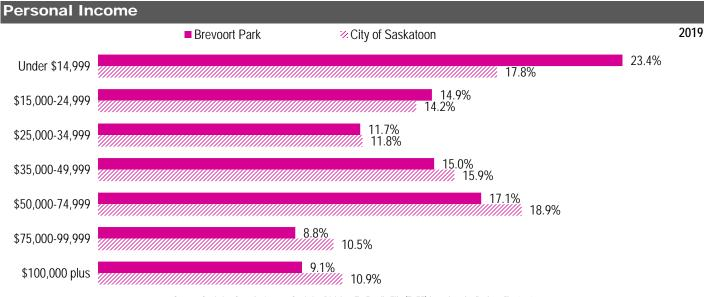
Source: City of Saskatoon, City Clerk's office; Elections Saskatchewan; and Elections Canada

Licensed Home-Based Businesses			
	2019	2020	
Saskatoon	4958	5280	
Brevoort Park	72	74	

Source: City of Saskatoon, Business License Program

Labour Force		
		2019
	Brevoort Park	Saskatoon
Labour Force Participation Rate	70.7%	70.1%
Economic Dependency Ratio	17.4%	17.3%
Median Total Income (personal)	\$35,020	\$40,670
Provincial Index of Median Income (base=100)	89.50	103.90
Canadian Index of Median Income (base=100)	92.90	107.80

Source: Statistics Canada, Income Statistics Division, T1 Family File (T1FF) based on the final tax file, 2019



Source: Statistics Canada, Income Statistics Division, T1 Family File (T1FF) based on the final tax file, 2019

