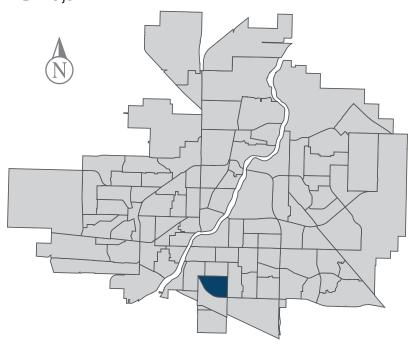
Avalon

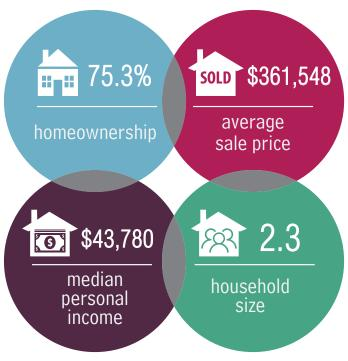
MUNICIPAL WARD 7



Population 3,347



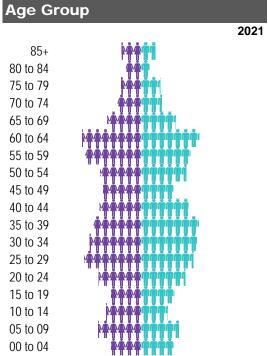
COMMUNITY QUICK FACTS





AVALON

2018 2019 2020 2021 Source: eHealth Saskatchewan, 2021



Ethnic Diversity

100

Female

200

2016
0.15
0.45

Source: eHealth Saskatchewan, 2021

100

Male

200

Source: 2016 Census

Mother Tongue	
Top Languages	2016
English	2770
French	90
German	35
Ukrainian	30

Mode of Travel to Work 2016 Driver: Car, Truck, Van 65 Passenger: Car, Truck, Van 105 Walked 145 Bicycle 50

Source: 2016 Census Long Form

1 10

Other

Registered Vehicles			
	2019	2020	
Total (LV & PV)	2343	2410	
Per Person	0.7	0.7	
Saskatoon Per Person	0.6	0.7	

LV - light vehicles (commercial & private) PV - private passenger vehicle Source: SGI

Education Level	
	2016
No Certificate/diploma/degree	345
High school certificate or equivalent	695
Apprentice/trades certificate/diploma	265
College/CEGEP/non-university cert./dipl.	465
University diploma or degree	855

 Postsecondary Enrolment

 2018
 2019
 2020

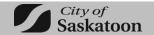
 Saskatchewan Polytechnic
 54
 59
 42

 University of Saskatchewan
 132
 136
 140

Source: 2016 Census Long Form

Source: Saskatchewan Polytechnic Administrative Office and University of Saskatchewan Registrar's Office

Enrolment by School			
P- Saskatoon Public School	S - Gre	eater Saskatoon	Catholic Schools
	2018	2019	2020
Georges Vanier School (s)	453	479	442
John Lake School (p)	217	226	218

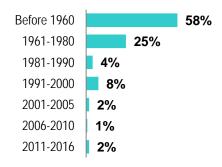


Household Structure 2016 One-family households 870 Multiple-family households 15 Non-family households 450 Total lone-parent families 150 Total households 1335 Household size 2.3

Source: 2016 Census

Age of Dwelling

2016



Source: 2016 Census

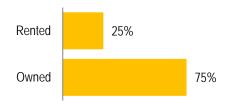
Housing Affordability			
Median Multiple	2019	2020	
Saskatoon	4.11	3.98	
Avalon	4.39	4.23	
Note: Median Multiple of 3.0 & under is rated as "affordable"			

Source: City of Saskatoon, Assessment & Taxation and RBC Economics Research

Housing Costs	
	2016
Average Owner's Major Payments	\$1,249
Average Gross Rent	\$1,114

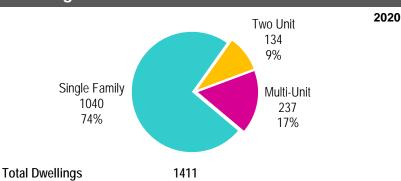
Housing by Tenure 2016

Source: 2016 Census



Source: 2016 Census

Dwelling Unit Count



Neighbourhood Area 145.8 hectares **360.2** acres **Dwelling Units per Area** 9.7 per hectare 3.9 per acre

Source: City of Saskatoon, Planning & Development

Real Estate Sales		
2020	No. of Sales	Average Price
Condo Townhouse	2	\$ 441,000
High Rise Apt Condo	0	\$ -
Low Rise Apt Condo	0	\$ -
Semi-detached	1	\$ 467,500
Semi-detached - two titles	0	\$ -
Single Family Dwelling	44	\$ 355,528

Source: City of Saskatoon, Assessment & Taxation

Park Space			
2021	Hectares	Acres	
Total Park Area	4.0	9.8	
Population per Park Area	840.8	340.3	

Park Type: N - Neighbourhood D - District MD - Multi-district SU- Special Use I - Industrial

Avalon	N	1.8	4.4
CP Seeley	N	0.5	1.3
John Lake	N	1.7	4.1

Source: City of Saskatoon, Planning & Development

AVALON

Voter T	urn-ou	t (%)
Provincial	2007	84%
Federal	2008	59%
Civic	2009	36%
Federal	2011	59%
Provincial	2011	62%
Civic	2012	43%
Federal	2015	74%
Provincial	2016	45%
Civic	2016	44%
Federal	2019	73%
Provincial	2020	61%
Civic	2020	37%

Source: City of Saskatoon, City Clerk's office; Elections Saskatchewan; and Elections Canada

Licensed Home-Based Businesses			
	2019	2020	
Saskatoon	4958	5280	
Avalon	68	71	

Source: City of Saskatoon, Business License Program

Labour Force		
		2019
	Avalon	Saskatoon
Labour Force Participation Rate	71.4%	70.1%
Economic Dependency Ratio	16.6%	17.3%
Median Total Income (personal)	\$43,780	\$40,670
Provincial Index of Median Income (base=100)	111.80	103.90
Canadian Index of Median Income (base=100)	116.10	107.80

Source: Statistics Canada, Income Statistics Division, T1 Family File (T1FF) based on the final tax file, 2019

