



City of Saskatoon - East Sector Summer Natural Area Screening Study

Submitted to:

Mr. Terry Fusco Community Services Department City Hall 222 3rd Avenue North Saskatoon, Saskatchewan S7K 0J5

REPORT



Report Number: 11-1361-0051

Distribution:

5 Copies - City of Saskatoon,Saskatoon, Saskatchewan (+pdf)2 Copies - Golder Associates Ltd.,Saskatoon, Saskatchewan





Table of Contents

1.0	INTRO	DUCTION	3
	1.1	Study Area	3
2.0	VEGET	ATION COMMUNITIES AND LISTED PLANT SPECIES	3
	2.1	Methods	6
	2.2	Results	6
	2.3	Discussion	8
	2.4	Summary	10
3.0	WILDL	IFE AND WILDLIFE HABITAT ASSESSMENT	10
	3.1	Methods	10
	3.2	Results	11
	3.3	Discussion	11
	3.4	Summary	15
4.0	WETLA	AND CLASSIFICATION AND WATER QUALITY	16
	4.1	Watercourses and Wetlands	16
	4.2	Water and Sediment Quality	16
	4.3	Methods	18
	4.4	Results	19
	4.4.1	Limnology	19
	4.4.2	Water Quality	23
	4.4.3	Sediment Quality	24
	4.5	Discussion and Summary	24
5.0	HERITA	AGE RESOURCE IMPACT ASSESSMENT	25
6.0	CONCL	_USION	25
7.0	CLOSU	JRE	28
o n	LITER	ATURE CITED	20





Table of Contents (continued)

TABLES		
Table 1:	Provincially Tracked Plant Species Documented in the Study Area	6
Table 2:	Provincially Tracked Plant Species Found in the Study Area during 2011 surveys	8
Table 3:	Federal and Provincial Listed Wildlife Species that Could Occur or were Observed Within the Study Area	12
Table 4:	Revised List of Waterbodies Selected for Water Depth, Limnology, and Water and Sediment Quality Sampling	18
Table 5:	Sampling Locations in City of Saskatoon East Sector, August 3 to 5, 2011	19
Table 6:	Summary of Surface Limnology Measurements for Sampled Wetlands, City of Saskatoon East Sector, August 3 to 5, 2011	20
FIGURES		
Figure 1:	Spring and Summer Vegetation and Wildlife Survey Target Areas	4
Figure 2:	Sensitive Plant and Wildlife Locations in the Study Area	5
Figure 3:	Wetland Inventory Map	7
Figure 4:	Aquatic Inventory Map	17
Figure 5:	Relationship Between Dissolved Oxygen Levels and Maximum Depth in Selected Wetlands, Saskatoon, August 3 to 5, 2011	20
Figure 6:	Temperature and Dissolved Oxygen Profiles, and Secchi Depth for Selected Wetlands, Saskatoon, August	21

APPENDICES

APPENDIX A

Photoplates

APPENDIX B

List of Plants Observed within the Study Area

APPENDIX C

Habitat Descriptions and Listed Plant and Wildlife Species Observed During the Summer 2011 Field Assessment

APPENDIX D

Wildlife Species Observed at Selected Wetlands and at Kernen Prairie

APPENDIX E

Wetland Classification (Stewart and Kantrud 1971)

APPENDIX F

Aquatic Communities and Water and Sediment Quality

APPENDIX G

Heritage Resource Review





1.0 INTRODUCTION

As part of the long-term urban planning objectives, the City of Saskatoon (City) is evaluating a land area on the southeast boundary of the existing City limits. A component of the planning process, amongst other variables, is to identify and evaluate biophysical attributes that may potentially need to be protected, preserved, and/or considered as part of future developments. To initiate the aforementioned, the City retained Stantec Consulting Ltd. (Stantec) in 2010 to conduct the Fall Natural Area Screening Review in order to provide baseline ecological information for the East Sector Plan Study.

Subsequent to the fall survey, the City issued a Request for Proposal (RFP) on July 4, 2011 for work pertaining to the completion of the summer component (second part) of the East Sector Summer Natural Area Screening Study (Project). Golder Associates Ltd. (Golder) was selected to conduct surveys to supplement the Fall Natural Area Screening review conducted by Stantec.

The baseline vegetation and wildlife field surveys conducted in the late fall of 2010 identified 31 quarter sections with habitat types, primarily wetlands, wooded patches, shelterbelts, and remnant native grassland, that may be suitable for or support rare species. Stantec (2010) recommended that further plant and wildlife assessments be conducted during the appropriate time period (e.g., during the active growing and breeding period). In addition to conducting vegetation, wildlife, and habitat surveys/assessments, Golder conducted a wetland classification, as well as water and sediment quality surveys. Water quality measurements (i.e., water temperature, dissolved oxygen [DO], pH, and conductivity) were taken, and water and sediment samples were collected for chemical analysis from representative waterbodies in the Project Area.

For the purpose of this report, all species identified by the Saskatchewan Conservation Data Centre (SKCDC), Committee on the Status of Endangered Wildlife in Canada (COSEWIC) and Schedule 1 of the *Species at Risk Act* (*SARA*) will be referred to as "listed species". Specific rankings and/or designations for a species was also provided in relevant tables contained within the report.

A portion of the Project Area in NE 19-36-4 West of the Third Meridian (W3M) was also identified by the City as requiring further investigation with regards to an archaeological site. Golder contacted the Heritage Conservation Branch regarding this location and further discussion regarding this site is presented in Section 5.0 of this report.

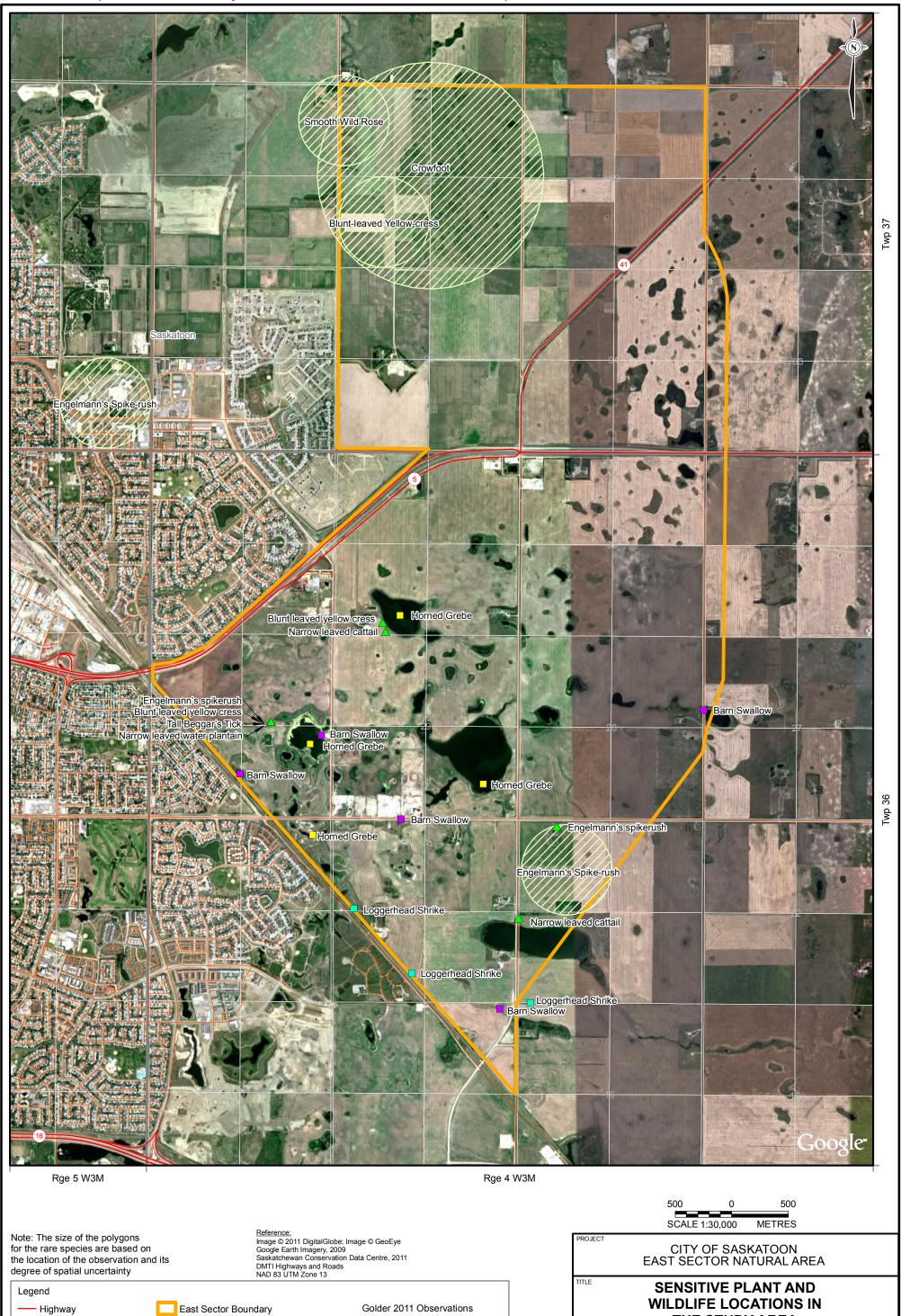
1.1 Study Area

Figure 1 outlines the Study Area and the 31 quarter sections that were identified by Stantec (2010) as requiring additional assessments for listed plant and wildlife species.

2.0 VEGETATION COMMUNITIES AND LISTED PLANT SPECIES

Based on a review of the SKCDC database, Stantec (2010) identified four provincially tracked plant species that were previously documented in the Study Area and designated 500 m buffer. These species, along with species found during the Golder 2011 survey are illustrated in Figure 2 and are listed in Table 1 along with their provincial ranking and preferred habitat types.





Historical Rare Plant Occurence (SKCDC) Barn Swallow Sighting

Horned Grebe Sighting

A Rare Plant Location

Loggerhead Shrike Sighting

Road

Township/Range Boundary

Quartersection Boundary

Section Boundary

Golder

GIS MK 23/08/11

CHECK DW 30/08/11

CHECK DW 30/08/11

FIGURE: 2

THE STUDY AREA



Table 1: Provincially Tracked Plant Species Documented in the Study Area

Common Name	Scientific Name	Provincial Ranking	Preferred Habitat (Harms et al. 1992)	
Crowfoot violet	Viola pedatifida	S3	Mesic usually sandy grasslands	
Engelmann's spikerush	Eleocharis engelmannii S2		Drying open slough bottoms and tilled field depressions	
Smooth wild rose	Rosa blanda	S1S2	Open riparian deciduous or mixed woods and shrub thickets	
Blunt leaved yellow cress	Rorippa curvipes var. truncata	S2S3	Margins of prairie sloughs and moist depressions in cultivated fields	

Provincial Rank Definitions

- S1 Extremely Rare 5 or fewer occurrences in Saskatchewan, or very few remaining individuals.
- S2 Rare $-\,6$ to 20 occurrences in Saskatchewan, or few remaining individuals.
- S3 Rare/Uncommon 21 to 100 occurrences in Saskatchewan; may be rare and local throughout province or may occur in a restricted provincial range (may be abundant in places).

2.1 Methods

To assess general vegetation community composition and structure, as well as the presence of listed species or occurrence of their preferred habitat, a combination of road-side and pedestrian surveys were conducted in the Study Area on August 3 and 5, 2011, by Beryl Wait (vegetation specialist, Golder). From information provided in the Stantec (2010) report and Google Earth images, representative wetland and terrestrial communities were selected from the 31 quarter sections of the Study Area for the field assessments.

As the Study Area supports mostly agricultural or previously disturbed landscapes, the majority of the native vegetation communities are associated with wetlands, low areas or isolated treed patches and shelter belts. Considering that surface hydrological features are often the only remaining ecological habitat in intensely modified landscapes and because they can be important habitats to both plant and wildlife species, an attempt was made to sample a variety of wetland types (e.g., ephemeral, temporary, seasonal, semi-permanent, and permanent).

The selection of the wetland and type of wetland to be assessed was completed prior to the field survey and was based on the information provided in the Stantec (2010) report and the City provided map "City of Saskatoon Wetland Policy Study" (2009) (Figure 3). For consistency, the wetland ID numbers provided in the Stantec (2010) report were used in this report when referencing specific wetlands.

2.2 Results

The following five provincially tracked plant species were observed during the field surveys: Engelmann's spikerush (*Eleocharis engelmannii*), narrow leaved cattail (*Typha angustifolia*), narrow leaved water plantain (*Alisma gramineum*), blunt leaved yellow cress (*Rorippa curvipes* var. *truncata*), and beggar's tick (*Bidens frondosa*). All the above named plants were located in association with the margins of wetlands and with the exception of narrow leaved cattails, the remaining four were found in the gradually drying mudflat areas around wetlands. The status of each of these species and Golder's 2011 observations within the Study Area are described in Table 2 and their locations are presented in Figure 2.

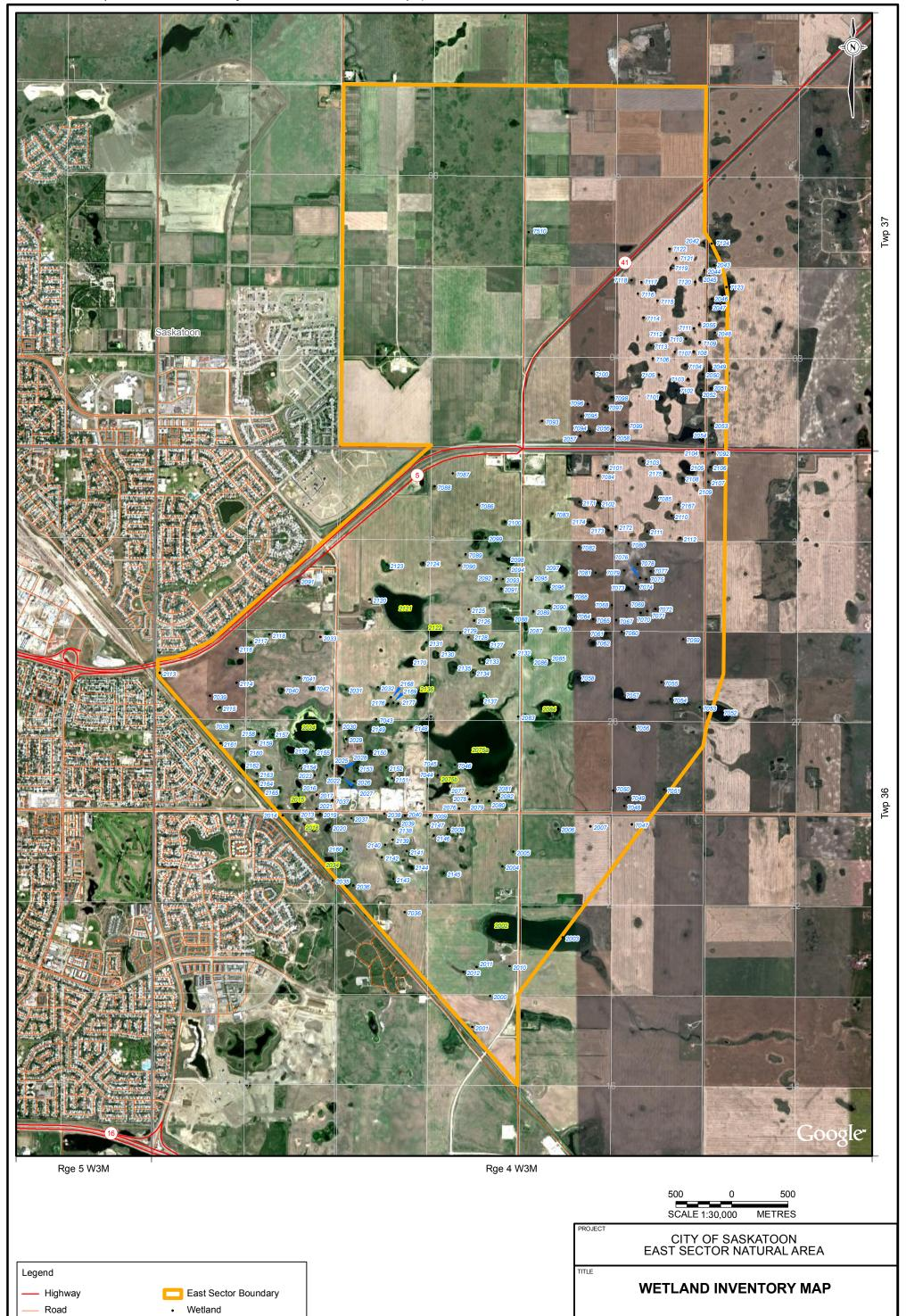


Township/Range Boundary

Quartersection Boundary

Section Boundary

Aquatics Sampled Wetland



Reference:
Image © 2011 DigitalGlobe
Image © GeoEye
Google Earth Imagery, 2009
DMTI Highways and Roads
NAD 83 UTM Zone 13

PROJECT 11-1361-0051 FILE No.

DESIGN SCALE AS SHOWN REV.

GIS MK 23/08/11
CHECK DW 30/08/11
REVIEW DW 30/08/11
REVIEW DW 30/08/11



Table 2: Provincially Tracked Plant Species Found in the Study Area during 2011 surveys

Common Name	Scientific Name Provincial Ranking		Golder 2011 Observations*		
Narrow leaved cattail	Typha angustifolia	S1?	Observed in wetland 2003 and wetland 2121.		
Narrow leaved water plantain	Alisma gramineum	S3	Located on the drying mudflat at the north end of wetland 2024.		
Engelmann's spikerush	Eleocharis engelmannii	S 2	Species historically documented in the NW 21-36-4 W3M (SKCDC 2011) was relocated on the north end of wetland 2006. Also located on the drying mudflat at the north end of wetland 2024.		
Blunt leaved yellow cress	Rorippa curvipes var. truncata	S2S3	Blunt leaved yellow cress was observed around the south margin of wetland 2121. Also located on the drying mudflat at the north end of wetland 2024.		
Tall beggar's tick	Bidens frondosa	S2S3	Located on the drying mudflat at the north end of wetland 2024.		

^{*} Coordinates for listed species locations found during the 2011 field surveys are included in Appendix C; wetland Id number corresponds to Stantec (2010).

Representative photographs of wetlands and other habitat assessed during the 2011 survey period can be found in Appendix A. A complete list of plant species observed within the Study Area is presented in Appendix B and the results of the vegetation assessment for each of the 31 quarter sections, with special attention to listed plant species potential, is presented in Appendix C. The legal land locations and associated Global Positioning System (GPS) location for each of the listed plant species observed within the Study Area are also presented at the end of Appendix C.

2.3 Discussion

Narrow Leaved Cattail

Narrow leaved cattail appears to be more common in Saskatchewan than currently documented, particularly on the east side of the province. This is an eastern species that appears to be establishing in wetlands in a gradual westward trend. The provincial S1 ranking means that the species is extremely rare having fewer than five documented locations in the province (SKCDC 2011). The "?" is attached because there are currently taxonomic classification uncertainties regarding this species that have yet to be resolved, making its assigned ranking tentative. According to the Flora of North America (2011) there is also some debate on whether the species should be considered introduced and thus classified as an evasive exotic in North America.

Cattails are prolific producers of light, wind blown seeds and are also vigorous vegetative reproducers from creeping rootstocks. They generally establish well and persist in and around the margins of suitable wetland habitats (i.e., slough, ditches, wetlands, dugouts, and creeks). Narrow leaved cattails differ from common cattail (*Typha latifolia*) in that they are generally taller, a darker green in color, have narrower leaves and longer and narrower seed heads with a distinct separation/gap between female and male flowering structures. However, one of the problems in the identification of the narrow leaved cattail is the occurrence of possible hybrids between it and common cattail, resulting in plants exhibiting characteristics of both species. Where both species are present, narrow leaved cattail tends to be located in areas with deeper standing water than common cattail. The majority of cattails observed around the wetlands in the Study Area were common cattail. In the Study Area, narrow leaved cattail appears to be limited in establishment to small clumps within semi-permanent and permanent wetlands.





Although this species was only observed at two locations within the Study Area, it is likely to occur in other wetlands, both within and outside the Study Area. Wetlands with the most potential to support this species are wetlands with established cattail bands and in particular Class 4 and Class 5 wetlands (Stewart and Kantrud 1971) with more persistent to permanent standing water.

Narrow Leaved Water Plantain

Narrow leaved water plantain is restricted in its North American distribution to the central and eastern plains regions. Its distribution in Saskatchewan marks part of its known northern range.

This species is similar in appearance to common water plantain (*Alisma trivale*, previously *Alisma plantagoaquatica*). However, narrow leaved water plantain, has narrow more linear leaves and the flower head is decumbent (flopped over) rather than erect (standing straight up). The majority of water plantain observed in the Study Area was common water plantain. In the one location where narrow leaved water plantain was observed, common water plantain was also present. Little is known about narrow leaved water plantain's preferred habitat, but is assumed that it is similar to common water plantain. The latter is typically found in the central depressions of Class 2 or Class 3 wetlands (Stewart and Kantrud 1971), where water is very shallow or dries into exposed mud flats. However, the species is also found around the drying mud margins or very shallow standing water areas of Class 4 or Class 5 wetlands. Suitable habitat for plantain species is present around several wetlands both within and outside the Study Area. It appears that the plant either establishes only occasionally or is frequently over looked due to similarity in appearance to a commonly occurring species.

Engelmann's Spikerush

The habitat for this annual species is described as fresh shores, marshes, and disturbed places (Flora of North America) or as drying open slough bottoms and tilled field depressions (Harms et al. 1992). Spike rushes, like many sedge species, are a difficult group of plants to identify at a field level or because correct identification is often determined by characteristics that can only be observed under a microscope. As such, the distribution of less common species within this group of plants could be under estimated due to limited collection and proper identification. Its limited occurrence could also be attributed to site specific growing conditions required on an annual basis or that suitable growing conditions for this species are found around the transitional margins of wetland depressions which, depending upon annual water levels, are usually tilled or cultivated during seeding. According to the Flora of North America (2011), this species is documented in most states (except the eastern seaboard) and most provinces along the 49th parallel. However, in Saskatchewan and a few central States, its distribution has not been confirmed. As such the, documented occurrences of this species in the province is very limited to 12 locals (Harms et al. 1992) and the lack of documentation in provinces/territories and northern states could indicate the documented locations of this species are isolated outliers along its northern most distribution.

Blunt Leaved Yellow Cress

Blunt leaved yellow cress is a widespread annual species found in western and central North America with its occurrence in the province representing part of its northern distribution. This plant is short-lived and found in terrestrial or wet, but not submerged habitat. This species can be found along muddy shores of lakes and wetlands, stream beds and banks, edges of cultivated fields, wet roadside, meadows, seepage areas, ditches, creeks, and gravel bars.





Factors that may influence blunt leaved yellow cress occurrence could be either their site dependent growing conditions that may change on an annual basis or suitable growing conditions for this species may often occurs in an area, that for the most part, is typically cultivated in most fields. This small non-descript weedy species is also likely and easily overlooked.

Like several annuals, this species may be more abundant in some years than others, and located in an area one year and not the next if conditions are unsuitable. This species likely occurs around the uncultivated margins of other wetlands in the Study Area; however, location and abundance from year to year could be highly unpredictable.

Tall Beggar's Tick

Tall beggar's tick is a widespread species in North America with the Canadian provinces demarking the northern extent of its range. This annual species can be found in a variety of habitats including moist woods, meadows, thickets, fields, roadsides, railroads, borders of streams, wetlands, sloughs, swamps, and ditches.

Although this species was only found at one location, it likely occurs sporadically throughout the Study Area, depending on site-specific conditions and advantageous annual establishment. The conditions preferred by this species are often already occupied by highly competitive perennial plant species. As an annual, suitable seed establishment sites may be limited in established plant communities.

2.4 Summary

During the 2011 survey, no rare or endangered plants, as defined by *SARA* and COSEWIC, were observed. In regards to the five provincially tracked species that were identified, their present habitats are typically associated with wetlands and wetland margins (e.g., wetland 2024). These habitat types in the Study Area are not limited in the region. Nonetheless, wetlands and their margins are under continuous pressure by development and agricultural practices that influence the features directly and indirectly by altering surface flow (recharge) to the basins and/or create isolation between basins.

3.0 WILDLIFE AND WILDLIFE HABITAT ASSESSMENT

A previous assessment conducted by Stantec (2010) identified 31 quarter sections that contained habitat that could potentially support a number of wildlife species, including listed species.

3.1 Methods

A search of the SKCDC (2011) database was conducted to determine if listed wildlife species were known to occur within in the Study Area. From information provided in the Stantec (2010) report, coupled with Google Earth images, representative habitat types that could support listed wildlife species within the 31 quarters were selected for a field assessment.

Surveys consisted of roadside and pedestrian observations, with wetland and surrounding terrestrial habitat scanned with the aid of binoculars and a spotting scope when required. Don Weidl (wildlife specialist, Golder) and Terry Hams (ecologist, Golder) conducted the surveys during the mornings of July 13, July 31, August 3, and August 17, 2011. A late evening survey was conducted by Don Weidl on August 8, 2011 to assess the area for species that are more active or exhibit crepuscular or nocturnal habits (e.g., common nighthawk [Chordeiles minor] and yellow rail [Coturnicops noveboracensis]).





Direct observations of species, as well as their detection sign (e.g., tracks, dens, burrows, burrow plugs, nests, feeding cavities, beds, scat/pellets, digs, and browse scars) were documented and recorded. Significant sightings such as listed species were marked using GPS coordinates.

3.2 Results

The search of the SKCDC (2011) database indicated one wildlife species adjacent to the Study Area. A historical record of a loggerhead shrike (*Lanius Iudovicianus excubitorides*) was identified in the SE 4-36-4 W3M, approximately 2.4 km south of the Study Area. However, the SKCDC data does not identify whether this observation was a nest or sighting, and does not give the date or year of the observation.

Of the nine listed wildlife species that were identified as potentially occurring in the Study Area (Stantec 2010), loggerhead shrike and horned grebe (*Podiceps auritus*) were observed during the 2011 surveys conducted by Golder. Since the completion of the Stantec (2010) field work, the barn swallow (*Hirundo rustica*) has been identified by COSEWIC as a threatened species. Barn swallows were also identified within the Study Area during the 2011 surveys. Table 3 describes the ranking, habitat preference and occurrence of the ten potential species, with specific information regarding the three species observed in 2011. The locations of the three listed species that were observed within the Study Area are shown in Figure 2.

Sixty-one wetlands within the 31 quarter sections, as well as the Kernen Prairie in E½ 8-37-4 W3M, were surveyed for wildlife and wildlife sign (Appendix C). Sixty-three species of birds, two species of mammals (muskrat [Ondatra zibethicus] and thirteen-lined ground squirrel [Spermophilus tridecemlineatus]), one reptile (western plains garter snake [Thamnophis radix]), and one amphibian (wood frog [Rana sylvatica]) were observed or heard during the surveys (Appendix D). The most common species recorded within the Study Area were American coot (Fulica americana) and red-winged blackbird (Agelaius phoeniceus), observed at 53% and 33% of the wetlands respectively.

3.3 Discussion

Although only three listed wildlife species were observed within the Study Area during the 2011 field survey, as described in Table 3, suitable habitat is present that could support other listed wildlife species depending on weather conditions and year to year habitat changes.

Loggerhead Shrike

The pair of loggerhead shrike located near the southeast boundary of the Study Area, likely relies on the east-west shelterbelt that consisted of Siberian elm (*Ulmus pumila*) and Manitoba maple (*Acer negundo*) as nesting habitat and the surrounding land for hunting. Loggerhead shrikes may also be taking advantage of house sparrows (*Passer domesticus*), which are associated with farmyards and houses on the east side of the City limits, as a prey source. This especially may be the case where residents have erected purple martin (*Progne subis*) houses that often attract house sparrows. Loggerhead shrike numbers have dwindled in the Saskatoon area over the past 35 years, which makes this nesting pair of special interest. Although nesting and foraging habitat is present at Kernen Prairie, no loggerhead shrikes were observed in this area during the 2011 survey. The activity restriction guidelines for development near an occupied loggerhead shrike nest are 400 m between May 1 and August 15 (Saskatchewan Environment [SE] 2003).





Table 3: Federal and Provincial Listed Wildlife Species that Could Occur or were Observed Within the Study Area

Common Name	(a)		Provincial Status ^(b)	Habitat	Occurrence rating and Golder 2011 observations in the Study Area*	
Loggerhead Shrike	Lanius Iudovicianus excubitorides	Threatened	S4B	Loggerhead shrikes prefer open areas with scattered shrubby growth. They can be found in open country, savannah, and desert scrub (Godfrey 1986). They typically breed in shelterbelts and willow-ringed wetlands on the prairies (Smith 1996). In the Saskatoon area, they are partial to farmyards, shelterbelts, and rural cemeteries, favouring caraganas or Manitoba maples as nest sites (Nature Saskatchewan 2002).	Moderate to High - potential habitat in the Study Area is limited to planted hedgerows and tall shrub areas. A pair with two fledged young was observed on the southeast edge of the Study Area. Single adults were also observed along the southwest perimeter of the Study Area near the Hillcrest Cemetery.	
Barn Swallow	Hirundo rustica	Threatened S5B S5M		During the breeding season, this species prefers to be in the vicinity of water for drinking, foraging, and providing mud for nest building.	High - suitable foraging and nesting habitat is found throughout the Study Area. In the City, barn swallows have been frequently observed in newer neighbourhoods (5 to 10 years old) when they appear to have available forage and find suitable nesting structures in covered, raised decks and below irregular protected roof lines of new homes (M. Ealey, pers. comm. 2011). Although a search for nests was not conducted during the 2011 surveys, barn swallows were observed at wetland 2024, 7052, 2000, and 2162 and over the City Yard.	
Common Nighthawk	Chordeiles minor	Threatened	S5B S5M	This species forages in the air over cities or open country. They roost in trees in open woodlands, fence posts in open areas, or on the ground. Nests on the ground in woodland openings and clearings, natural open areas, burnt lands, (Godfrey 1986; Smith 1996).	Moderate - foraging and nesting habitat is present within the Study Area, especially in E½ 8-37-4 W3M. Although this species was not recorded in the Study Area during the 2011 surveys, common nighthawks were reported over the south side of Saskatoon during the 2011 breeding season (D. Weidl, pers. comm. 2011) and likely could use segments of the Study Area for foraging or nesting.	





Table 3: Federal and Provincial Listed Wildlife Species that Could Occur or were Observed Within the Study Area (continued)

Common Name	Scientific Name	National Status ^(a)	Provincial Status ^(b)	Habitat	Occurrence rating and Golder 2011 observations in the Study Area*
Horned Grebe	Podiceps auritus	Special Concern	S5B	This species prefers small waterbodies (slough, wetlands, and dugout) with extensive marshy areas.	Moderate to High - suitable habitat for this species is present in the Study Area. Individual horned grebes were observed at four locations: wetland 2121, 2018, 2075, and 2024.
Short-eared Owl	Asio flammeus	Special Concern	S3B S2N	Short-eared owls typically prefer open grassland and hayland. Potential nesting and foraging habitat for short-eared owls is in the low areas containing native vegetation or grassy wetland margins (Godfrey 1986; Smith 1996).	Low to Moderate - potential habitat is present in the Study Area, but is limited to haylands, draws and patches of native grassland. No short-eared owls were identified during the 2011 surveys; however, habitat within the E½ 8-37-4 W3M (Kernen Prairie) would be considered suitable to support this species. This species has been recorded as nesting at Kernen Prairie in the 1960s (Nature Saskatchewan 2002).
Yellow Rail	Coturnicops noveboracensis	Special Concern	S3B S2M	Typically found nesting in marshes dominated by sedges, grasses, and rushes where there is little or no standing water (generally 0.0 cm to 12.0 cm water depth) and where the substrate remains saturated throughout the summer (Smith 1996).	Moderate - suitable habitat is present in the Study Area; however, this species was not observed or heard during the 2011 surveys. According to Nature Saskatchewan (2002), the closest known nesting areas include Pike Lake, Porter Lake, and North End Slough at Blackstrap Reservoir.
Olive-sided Flycatcher	Contopus borealis	Threatened	S4	Nesting habitat includes many forest types; mixed age stands with openings and tall snags are much preferred to homogeneous forests (Smith 1996).	Low to Moderate - this species is a spring and fall migrant through the Study Area. Olive-sided flycatchers are often observed within City limits during migration (D. Weidl, pers. comm. 2011), however, due to the timing of the 2011 survey, this species was not observed in the Study Area.
Rusty Blackbird	Euphagnus carolinus	Special Concern	S4B	Rusty blackbirds typically prefer wet woods and tall shrubbery around pools of water (Godfrey 1986). It is a fairly common resident of the bogs and fens of the north, and nests in trees generally near standing water (Godfrey 1986; Smith 1996).	Low - species is a transient or winter visitant for the Study Area. This species was not seen during the 2011 surveys; however, timing of these surveys would be considered to be too early to observe any fall migrants or winter visitants.





Table 3: Federal and Provincial Listed Wildlife Species that Could Occur or were Observed Within the Study Area (continued)

Common Name	Scientific Name	National Status ^(a)	Provincial Status ^(b)	Habitat	Occurrence rating and Golder 2011 observations in the Study Area*
Northern Leopard Frog	Rana pipiens	Special Concern	S3	The northern leopard frog requires a mosaic of habitat types to meet the life stages and inhabits scattered, permanent, small water bodies with emergent vegetation in the spring for breeding, and over-wintering, and moves out to the permanent wet areas, which may be adjacent to the breeding sites in summer (AFW 1991; ASRD 2003).	Low to Moderate - potential habitat (i.e., permanent, clear wetlands and watercourses) is limited in the Study Area. Northern leopard frogs have previously been documented within the South Saskatchewan River within the City D. Weidl, pers. comm. 2011).

Bold = species observed within the Study Area during the Golder 2011 surveys.

AFW = Alberta Fish and Wildlife; ASRD = Alberta Sustainable Resource Development.

Provincial Rank Definitions

- S1 Extremely Rare 5 or fewer occurrences in Saskatchewan, or very few remaining individuals.
- S2 Rare 6 to 20 occurrences in Saskatchewan or few remaining individuals.
- S3 Rare/Uncommon 21 to 100 occurrences in Saskatchewan; may be rare and local throughout province or may occur in a restricted provincial range (may be abundant in places).
- S4 Common more than 100 occurrences; generally widespread and abundant, but may be rare in parts of its range.
- S5 Very Common more than 100 occurrences wide spread and abundant, but may be rare in parts or its range.
- SH Historically known from Saskatchewan, but not verified recently (typically not recorded in the province in the last 20 years. Suitable habitat is thought to be still present in the province and there is reasonable expectation that the species may be rediscovered.
- B for a migratory species, rank applies to the breeding population in the province.
- M for a migratory species, rank applies to the transient population in the province.
- N for a migratory species, rank applies to the non-breeding population in the province.



⁽a) COSEWIC (2011).

⁽b) SKCDC (2011).

^{*}Coordinates for listed species locations found in Appendix C.



Horned Grebe

Horned grebes were found at four wetland locations, but likely are present on several other wetlands in the Study Area. One of the wetlands was a Class 3 (Stewart and Kantrud 1971) and the other three were Class 5. The wetland classification system used is described in more detail in the following section and in Appendix E. Horned grebe numbers continue to decline, possibly due to the loss of suitable habitat through drainage of sloughs (Nature Saskatchewan 2002). Saskatchewan activity restriction guidelines recommend a 200 m set-back distance for horned grebe nests between May 15 and July 15 (SE 2003).

Barn Swallow

The barn swallow was added to the threatened list by COSEWIC in May 2011, and although the eastern Canadian populations have drastically declined, populations in western Canada have not seen the same impacts. However, the magnitude and geographic extent of the decline are cause for conservation concern (COSEWIC 2011). At this time, there are no recommendations for activity set-back distances for barn swallow nests.

3.4 Summary

Typically, wetland habitats that consist of greater structural heterogeneity will support a wider variety of wildlife species, as more ecological niches are available, and therefore have a higher relative importance or "value" (Wapple 1999). Parameters of the basin size and structure, and hydrological regime of each wetland dictate the types of vegetation communities and habitat associations, and ultimately which wildlife species they will support (Environment Canada 2000).

During the wetland surveys, the largest number of species observed was at the 2024 Class 5 wetland (Stewart and Kantrud 1971) with 25 species. The 2121 and 2075 Class 5 wetlands had 21 and 20 species observed respectively. These wetlands provide habitat and food for breeding and staging waterbirds such as grebes, Canada geese (*Branta canadensis*), diving and dabbling ducks, coots, terns and gulls. Several broods of ducks, coots and grebes were observed on most wetlands in the Study Area. Although time and effort during the surveys likely has an influence on the number of species observed, species diversity was much higher at Class 5 wetlands than other wetland classes. For example, as noted above, wetland 2024, had a diverse number of species including three species of grebes, one species of heron, seven species of ducks, four wading birds, two gull/tern species, one nonpasserine (nonperching) species, and four passerine (perching) birds.

The five larger waterbodies in the Study Area, 2024, 2121, 2075, 2002 and 2003, support a diverse number of wildlife species and although they are not connected by waterways, it is likely that wildlife, especially birds, rely on their close proximity to each other. If birds are disturbed off one of these waterbodies by human activity or predators, escape cover in adjoining waterbodies is very close. Although not observed during the 2011 survey, a wildlife corridor could be present between wetlands 2075 and 2024, a distance of approximately 800 m with several Class 1 wetlands (Stewart and Kantrud 1971) providing limited cover for wildlife.

As part of a more detailed Neighbourhood Concept Plan process, it would be valuable to conduct further surveys at the five waterbodies listed above. These surveys could concentrate on detailed spring and fall staging waterbird use, as well as more detailed breeding waterbird information. In addition, confirmation of the loggerhead shrike nest in NW 16-36-4 W3M and continued listed species searches at the Kernen Prairie for this species as well as other listed wildlife species could provide valuable information in the preparation of the Neighbourhood Concept Plan. On going consultation with the University of Saskatchewan is recommended to incorporate wildlife and plant assessments conducted by their staff and students into the planning process.





4.0 WETLAND CLASSIFICATION AND WATER QUALITY

4.1 Watercourses and Wetlands

An external drainage is a local water run or channel connecting internal drainage basins or depressions. No external drainages were observed in the Study Area; however, due to high water levels, wetlands 2121 and 2122, as well as two basins of 2075, were connected through low, water-filled depressions. Where not impacted by structural disturbances (i.e., railroad tracks, roads), slopes surrounding the wetlands were flat to moderate, characteristic of the flat to moderately rolling topography throughout the Study Area.

Based on a review of Google Earth images and vegetation information gathered during the 2011 field surveys, the 61 wetlands that were assessed were classified as per Stewart and Kantrud (1971) wetland classification methods (see Appendix E). Using this method, a permanency class is determined based on the distributional pattern of vegetation zones occupying greater than five percent of the wetland and occurring in the central or deeper part of the wetland area being classified. These permanency classes range from ephemeral to permanent and include both alkali and fen wetlands and lakes. The classification assigned to each of the wetlands visited is presented in Appendix E with the Class distribution as follows: Class 1 = 12, Class 2 = 18, Class 3 = 7, Class 4 = 11, and Class 5 = 13.

The majority of wetlands present in the Study Area vary from shallow basins that support surface water on a temporary basis in cultivated fields or hayfields, to permanent open water sloughs with well developed emergent vegetation communities dominated by cattails (*Typha* spp.) and bulrushes (*Scirpus* spp.).

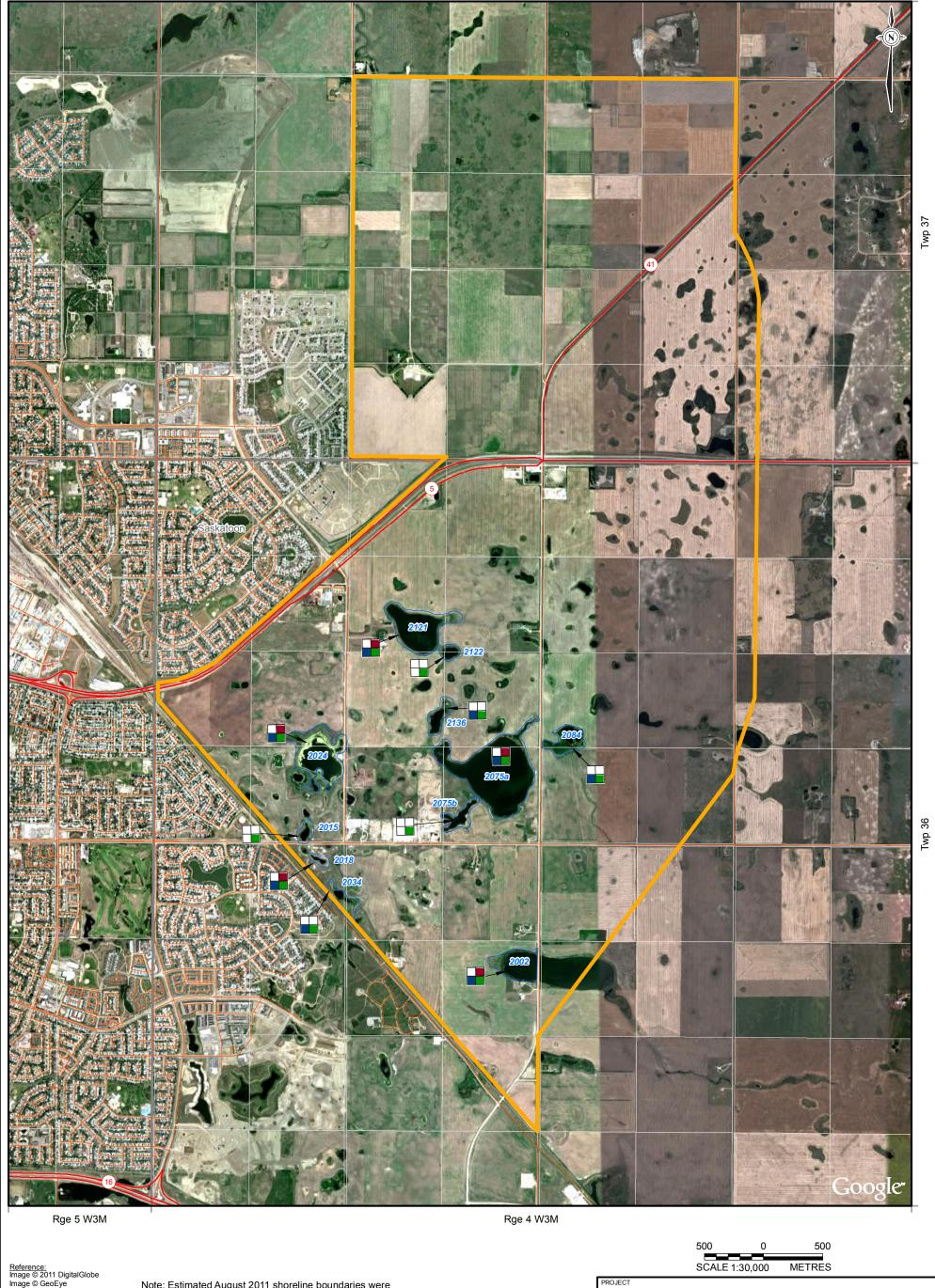
A wetland classification survey to investigate and document wetlands with water surface areas in excess of 1.0 hectares in size and associated surface hydrological features occurring in the Study Area was completed on selected waterbodies August 3 to 5, 2011, by Francine Audy (aquatic biologist, Golder) and Jamie Sparrow (ecologist, Golder). In addition, these wetlands were characterized according to their surrounding slope and catchment characteristics.

All of the eleven wetlands that were sampled for hydrological features (Figure 4) were considered permanent wetlands, characterized by dominant vegetation species as duckweed (*Lemma* spp.), and pondweed, bulrushes, and cattails. These wetlands supported open water with scattered diffuse open stands of emergent cover or central expanses of open water surrounded by peripheral bands of emergent cover.

4.2 Water and Sediment Quality

Golder originally proposed water and sediment quality sampling of the eleven largest waterbodies within the Project Area boundary. However, at the client's request (T. Fusco, pers. comm. 2011a), the list of waterbodies selected for water and sediment quality sampling was modified to move the focus of the sampling to waterbodies located in the area of Section 29. This area is part of Phase 1 of the Project. Eleven wetlands in this area were assessed (Table 4) between August 3 and 5, 2011.





Reference: Image © 2011 DigitalGlobe Image © GeoEye Google Earth Imagery, 2009 DMTI Highways and Roads NAD 83 UTM Zone 13

Note: Estimated August 2011 shoreline boundaries were expanded from the Google Earth background coverage (current 2009) due to high water levels during field programme.

Legend

Highway

Road

Township/Range Boundary

Section Boundary

Quartersection Boundary

Limnology/
Depth

CITY OF SASKATOON EAST SECTOR NATURAL AREA

TITLE

AQUATICS INVENTORY MAP

	PROJEC1	Γ 11	1-1361-0051	FILE No.		
	DESIGN			SCALE AS SHOWN	REV.	0
Golder Golder	GIS	MK	18/08/11			
Associates	CHECK	DW	30/08/11	l FIGURI	E: 4	
Saskatoon, Saskatchewan	REVIEW	DW	30/08/11			



Table 4: Revised List of Waterbodies Selected for Water Depth, Limnology, and Water and Sediment Quality Sampling

	,				
City of Saskatoon Wetland Number	Estimated Surface Area ^(a) (hectares)	Water Depth ^(b) (m)	Limnology and Depth	Water Chemistry	Sediment Chemistry
2002	8.63	1.8	yes	yes	yes
2015	2.11	1.25	yes	-	-
2018	1.26	1.4	yes	yes	yes
2024	16.88	1.9	yes	yes	yes
2034	5.02	1.0	yes	yes	-
2075a	34.58	2.0	yes	yes	yes
2075b	4.08	1.6	yes	-	-
2084	5.97	0.7	yes	yes	-
2121	15.71	1.6	yes	yes	yes
2122	1.87	1.8	yes	-	-
2136	3.95	2.1	yes	yes	-

⁽a) Estimated August 2011 shoreline boundaries were expanded from the Google Earth background coverage (current to 2009) due to high water levels during the 2011 field program.

4.3 Methods

Limnology measurements (i.e., water temperature, DO, pH, and specific conductivity) were collected using a YSI 600QS-O-M sonde, at the deepest location in each wetland. The YSI was calibrated according to manufacturer directions. Water depth was initially assessed using a hand-held depth sounder, and the value was confirmed using a weighted line at the end of the sampling session. Limnology measurements were measured at each 0.5 m of depth, from the water surface to the wetland bottom. Secchi depth was measured on the shaded side of the canoe, without sunglasses on which otherwise could lead to inaccurate reading.

Surface grab water samples were collected approximately 30 cm below the water surface, using a triple rinsed 4 litres jug. Preservatives were added to the water samples when required for laboratory analysis purposes. For parameters requiring field filtration, the water samples were filtered at Golder's office using a filtering tower in association with a geo-pump, and a sterile, 47 mm diameter, 0.45 µm mesh filter. Appropriate preservatives were added to the filtered samples. For chlorophyll-a, water was processed as above, but the filters were retained, wrapped in aluminum foil, identified, and frozen. Water samples and filters for chlorophyll-a analysis were submitted to Saskatchewan Research Council Environmental Analytical Laboratories for chemical analysis of conventional parameters, major ions, and nutrients. Data quality was assessed using the results of a field duplicate and a field blank samples. A duplicate sample is a sample of water used to check the precision of the analytical results. A field blank is a set of bottles filled with de-ionized water in the field. This set of samples was treated the same as the actual samples (i.e., filter when required, add preservative when required).



⁽b) As measured during August 2011 field survey.

^{- =} not applicable.



Sediment samples were collected using a standard Ekman grab (0.0232 m²). The Ekman sampler (jaw opened) was rinsed twice with ambient water prior to sampling, to ensure no sediment or other material was attached. Each sediment sample was placed into an individual unlabelled polyethylene bag. The sample was then double bagged and a waterproof paper label was inserted between the bags. The outer bag was labelled with a waterproof label. Sediment samples were submitted to ALS Environmental for chemical analysis of metals and mercury in the sediments. A duplicate sediment sample was also submitted to the laboratory in order to assess data analysis quality.

Chain-of custody (COC) forms were completed to track each sample during shipment. The COC forms accompanied the water and sediment samples to their respective laboratories.

Fish presence/absence surveys were not carried out, since the deepest wetland of those sampled was only 2.1 m deep, much less than the minimum depth required for overwinter fish survival in central Saskatchewan.

4.4 Results

Eleven wetlands were assessed for limnology. Eight wetlands were assessed for water quality (plus a duplicate and a field blank). Five wetlands were assessed for sediment quality (plus a duplicate). Location (UTM coordinates) of all sampling stations are presented in Table 5.

Table 5: Sampling Locations in City of Saskatoon East Sector, August 3 to 5, 2011

Station Name	UTM Coordinates (NAD 83, Zone 13)				
Station Name	Easting	Northing			
2002*	395250	5773877			
2015	393442	5775042			
2018	393588	5774779			
2024	393575	5775588			
2034	393723	5774489			
2075a	395160	5775469			
2075b	394711	5775104			
2084	395687	5775833			
2121	394486	5776612			
2122	394675	5776532			
2136	394580	5775982			

^{*} Duplicate taken.

4.4.1 Limnology

Limnology was measured at 11 selected wetlands (Figure 4; Appendix F, Table F-1). Most measured surface water parameters were highly variable (Table 6). DO values ranged from 4.8 to 17.0 milligram per litre (mg/L). DO levels tended to increase as maximum water depth increased in sampled wetlands (Figure 5). However, no similar relationship was observed between increasing surface area (hectares) and DO levels in the same wetlands. Water temperatures measured during the sampling period were relatively warm and ranged from 19.4° C to 25.2° C. Specific conductivity ranged from 660 to 2,879 microSiemens per centimetre (μ S/cm); pH ranged from 8.4 to 10.0.





Table 6: Summary of Surface Limnology Measurements for Sampled Wetlands, City of Saskatoon East Sector, August 3 to 5, 2011

Waterbody	Secchi Depth (m)	Max Depth (m)	Dissolved Oxygen (mg/L)	Water Temperature (°C)	Specific Conductivity (µS/cm)	рН
2002	1.4	1.8	11.3	22.3	861	9.0
2015	1.25	1.25	9.1	22.5	1,693	8.7
2018	1.0	1.4	4.9	19.4	2,879	8.5
2024	0.7	1.9	11.0	21.9	1,629	8.7
2034	1.0	1.0	6.6	21.5	1,722	8.4
2075b	1.6	1.6	12.3	24.7	1,528	9.1
2075a	0.75	2.0	17.0	25.2	1,206	9.7
2084	0.25	0.7	4.8	19.5	1,481	8.9
2121	1.6	1.6	10.5	21.4	660	10.0
2122	1.8	1.8	11.8	21.4	739	9.4
2136	0.4	2.1	12.9	24.9	1,434	8.6

m = metre; mg/L = milligrams per litre; $^{\circ}$ C = degrees Celsius; μ S/cm = microSiemens per centimetre.

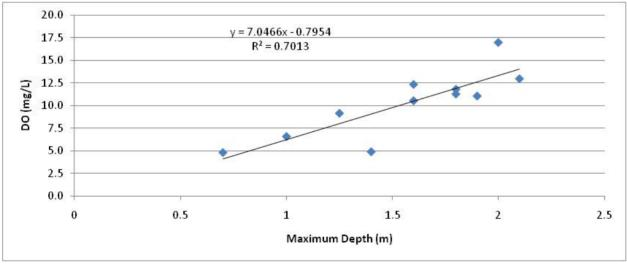


Figure 5: Relationship Between Dissolved Oxygen Levels and Maximum Depth in Selected Wetlands, Saskatoon, August 3 to 5, 2011

Limnology profiles were also measured for the 11 sampled wetlands (Figure 6). Maximum water depth ranged from 0.7 m (Figure 6h, wetland 2084) to 2.1 m (Figure 6k, wetland 2136). Secchi depth ranged from 0.25 m (less than half the wetland depth; Figure 6h, wetland 2084) to 1.8 m (the bottom of the wetland; Figure 6j, wetland 2122).





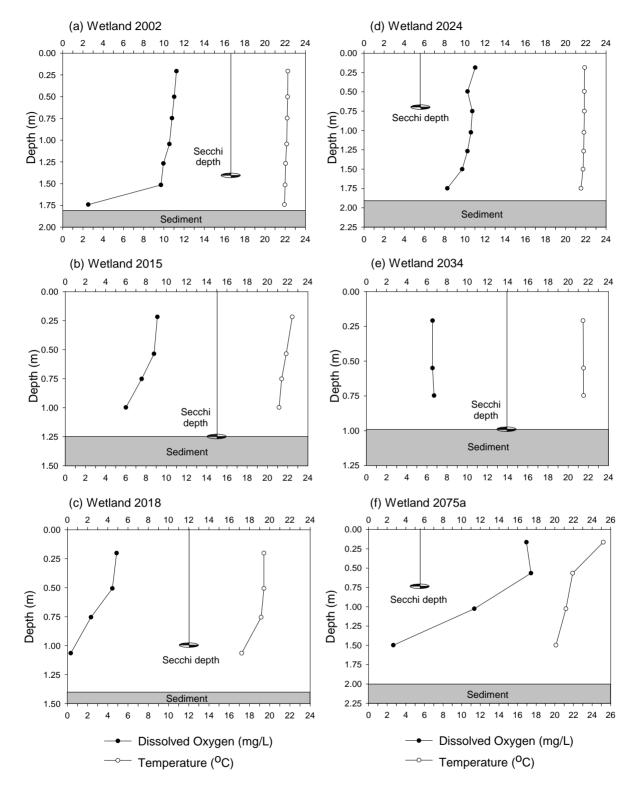


Figure 6: Temperature and Dissolved Oxygen Profiles, and Secchi Depth for Selected Wetlands, Saskatoon, August 3 to 5, 2011





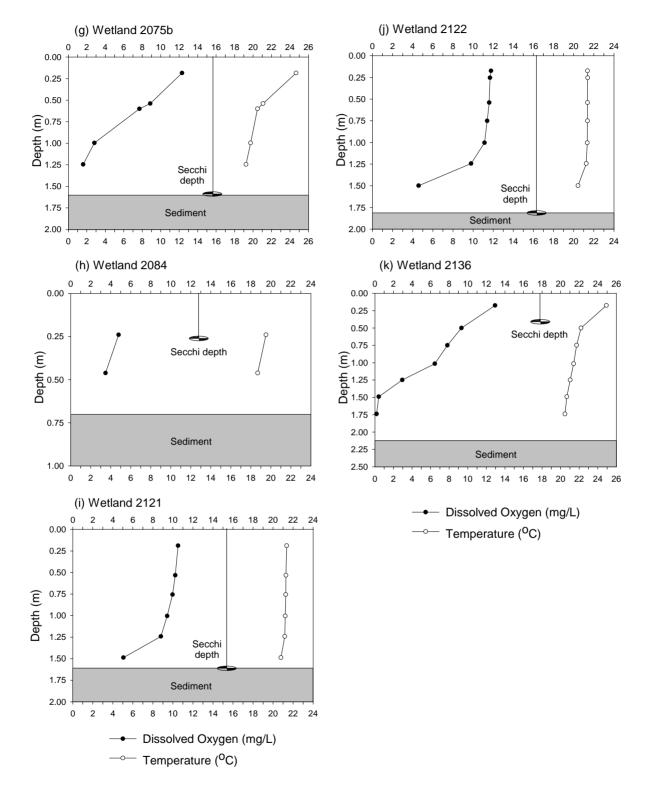


Figure 6: Temperature and Dissolved Oxygen Profiles, and Secchi Depth for Selected Wetlands, Saskatoon August 3 to 5, 2011 (continued)





DO levels throughout all wetland depth profiles ranged from hypoxic (0.2 mg/L) to supersaturated (17.4 mg/L; Appendix F, Table F-1). Three wetlands had DO levels near the wetland bottom less than or equal to 2 mg/L (wetlands 2018, 2075a, and 2136; Figures 6c, 6f, and 6k). Decreased DO levels near the bottom of the wetlands are likely attributable to the oxygen demand from decaying plant material. The odour of hydrogen sulphide was noticed during sediment sampling in wetland 2018. Hydrogen sulphide forms under anoxic (oxygen absent) conditions. Water temperatures through all profiles ranged from 17.2 to 25.2°C (Appendix F, Table F-1). However, water temperatures within individual wetland depth profiles were uniform (range of 0°C) in wetland 2034 (Figure 6e) or varied up to 5.5°C in wetland 2075b (Figure 6g).

4.4.2 Water Quality

Water quality samples were collected from eight wetlands; the results are presented in Appendix F, Table F-2.

Laboratory-measured pH values were basic and ranged from pH 8.11 to 9.72; pH in wetland 2075a (9.68) and wetland 2121 (9.72) were above the Canadian Water Quality Guidelines (CWQG) for the protection of aquatic life (freshwater) of pH 6.5 to 9.0. The hydroxide values were all below detection limits, as would be expected at pH values below 9.8 mg/L (Nalco Chemical Company 1997). The Phenolphthalein alkalinity was below detection limits for wetlands 2018 and 2034 (pH below 8.4), and then generally increased as the pH of the sampled wetlands increased. Total alkalinity values were highly alkaline and ranged from 204 to 368 mg/L.

Laboratory-measured specific conductivity, total dissolved solids (TDS), and sum of ions varied in a similar manner, with minimum values observed in wetland 2121 and maximum values in wetland 2018. Specific conductivity and TDS values ranged from slightly brackish (675 μ S/cm and 499 mg/L respectively in wetland 2121) to moderately brackish (2,930 μ S/cm and 2,210 mg/L respectively in wetland 2018; Stewart and Kantrud 1972). Sum of ions concentrations ranged from 507 mg/L (wetland 2121) to 2,320 mg/L (wetland 2018). Total suspended solids concentrations ranged from 1 mg/L (wetland 2121) to 11 mg/L (wetland 2136).

Total hardness concentrations ranged from 335 mg/L (wetland 2121) to 1,030 mg/L (wetland 2018) indicating very hard water (greater than 180 mg/L) in the study area (Canadian Council of Ministers of the Environment [CCME] 2007). Calcium and magnesium concentrations ranged from 60 to 111 mg/L and 45 to 184 mg/L, respectively, and account for most of the total hardness. Fluoride concentrations were generally above the CWQG of 0.12 mg/L for most of the wetlands.

Ammonia as nitrogen concentrations ranged from 0.01 to 0.15 mg/L; values for most wetlands were above the pH and temperature dependent Surface Water Quality Objectives (SWQO; Saskatchewan Environment 2006) and CWQG (CCME 2000) for total ammonia of 0.022 mg/L, except for wetland 2018 (0.01 mg/L). Potential natural sources of ammonia include decomposition of organic waste matter, animal waste, the discharge of ammonia by biota, and nitrogen fixation processes (CCME 2000). Potential agricultural sources of ammonia include intensive farming, accidental releases or spills of ammonia-rich fertilizer, and the decomposition of livestock wastes (CCME 2000). The active agricultural use of the study area potentially explains the observed concentrations. Nitrate and nitrite were below the reported detection limits of 0.04 and 0.03 mg/L, respectively, in all wetlands. Concentration of total Kjeldahl nitrogen ranged from 1.4 (wetland 2018) to 3.9 mg/L (wetland 2024). Ortho-phosphate as phosphorus concentrations ranged from <0.01 (wetland 2018) to 2 mg/L (wetland 2084). Concentrations of organic carbon and dissolved organic carbon (DOC) were lowest in wetland 2121 (22 and 21 mg/L, respectively) and highest in wetland 2084 (40 and 39 mg/L, respectively).





Detection limits for analysis of total metals were below the most conservative applicable guideline (SWQO or CWQG). Reported total metal concentrations were generally below the applicable detection limit or were below the applicable guideline, with three exceptions. Total arsenic concentrations at seven wetlands were above SWQO and CWQG of 5 μ g/L, ranging from 6.2 μ g/L (wetland 2002) to 17 μ g/L (wetland 2075a). Potential natural sources of arsenic include weathered rocks and soils; a potential agricultural source of arsenic includes herbicide usages (CCME 2001). The total aluminum concentration in wetland 2024 (0.1 mg/L) and total selenium concentration in wetland 2084 (0.001 mg/L) were equal to the SWQO and CWQG.

4.4.3 Sediment Quality

Sediment samples were collected from five wetlands; the results are presented in Appendix F, Table F-3.

Moisture content in sediment samples was generally similar among wetlands, ranging from 61.7% to 72.4%. Total organic carbon was variable among wetlands; lowest in wetland 2121 (3.15%) compared to highest in wetland 2002 (7.72/8.08%). Levels of inorganic carbon (IC) and carbonate calcium (CaCO $_3$) were higher in wetland 2018 (1.88% and 15.7%, respectively) compared to the range for all the other wetlands (0.33% to 0.53% and 2.74% to 4.42%, respectively). Levels of calcium (Ca), magnesium (Mg), and sodium (Na) were also higher in wetland 2018 (37,600, 13,200, and 1,460 milligrams per kilogram based on dry weight [mg/kg dw] of sample, respectively) compared to the range for all the other wetlands (12,200 to 17,900 mg/kg dw for Ca; 4,580 to 7,450 mg/kg dw for Mg; 200 to 650 mg/kg dw for Na).

Several sediment quality parameters (i.e., IC, CaCO₃ equivalent, Ca, Mg, Na, molybdenum [Mo], strontium [Sr], and uranium [U]) for wetland 2018 appear to be higher than levels found in the other sampled wetlands. Previous land use (i.e., snow deposit area) (T. Fusco, pers. comm. 2011b) may have had an influence on the sediment quality in this wetland.

In general, total metal concentrations were similar among wetlands, except for aluminum (Al), Mo, Sr, and U. Levels of Al ranged between 12,300 and 13,700 mg/kg in wetlands 2024 and 2075a, while they ranged between 7,850 and 9,890 mg/kg dw in the other wetlands. Mo was detected in wetland 2018 (1.8 mg/kg dw), while Mo levels were below detection limits (1.0 mg/kg dw) in all other wetlands. Levels of Sr were 99.3 mg/kg dw in wetland 2024 and 105 mg/kg dw in wetland 2018. Sr levels ranged from 55.9 to 70.6 mg/kg dw in the other wetlands. The U level was 5.57 mg/kg dw in wetland 2018, while U levels ranged from 1.30 to 2.74 mg/kg dw in the other wetlands.

Arsenic concentration in wetland 2075a (5.98 mg/kg dw) exceeded the Interim Freshwater Sediment Quality Guidelines of 5.9 mg/kg dw; all other concentrations ranged from 3.22 to 5.51 mg/kg dw. No other guideline exceedances were observed.

4.5 Discussion and Summary

Eleven wetlands in the Study Area were assessed for limnological characteristics. Surface DO levels tended to increase with increasing maximum water depth observed in the eleven wetlands. However, no similar relationship was observed between increasing surface area (hectares) and DO levels in the same wetlands. Three wetlands had DO levels near the wetland bottom less than or equal to 2 mg/L (wetlands 2018, 2075a, and 2136). Decreased DO levels near the bottom of the wetlands are likely caused by the oxygen demand resulting from the decay of plant material. A hydrogen sulphide odour was noticed during sediment sampling in wetland 2018. Hydrogen sulphide forms under oxygen depleted conditions. Surface water temperatures were relatively warm during the sampling period; while surface specific conductivity levels were above 1,000 μ S/cm in the majority of the wetlands (i.e., wetlands 2015, 2018, 2024, 2034, 2075a, 2075b, 2084, and 2136).





Eight wetlands were assessed for water chemistry. Water was alkaline in all wetlands, with pH values exceeding the CWQG in wetlands 2075a and 2121. Most wetlands had slightly brackish water, while wetland 2018 contained moderately brackish water. Water in the sampled wetlands was very hard; which was mainly attributable to high calcium and magnesium concentrations. Fluoride concentrations were also generally above the CWQG for most of the wetlands. Most ammonia as nitrogen concentrations were above the pH and temperature dependent SWQO and CWQG; the agricultural use of the area likely explains the observed concentrations. Total metal concentrations were generally either below the detection limits or below applicable guidelines. Total arsenic concentrations of most wetlands were above SWQO and CWQG; the soil and agricultural use of herbicides in the area possibly explains the observed concentrations.

Five wetlands were assessed for sediment chemistry. Wetland 2018 had the most distinctive sediment chemistry results among the five wetlands assessed. Several sediment quality parameters (i.e., IC, CaCO₃ equivalent, Ca, Mg, Na, Mo, Sr, and U) appear to be higher in wetland 2018 than levels found in the other sampled wetlands. Previous land use (i.e., snow deposit area) may have had an influence on the sediment quality in this wetland.

5.0 HERITAGE RESOURCE IMPACT ASSESSMENT

The June 29, 2011 RFP identified that an archaeological investigation was required on NE 19-36-4 W3M be conducted and the Saskatchewan Archaeological Resource Record be completed. A search of the Tourism, Parks, Culture and Sport - Heritage Conservation Branch on-line screening tool revealed that this land location was not heritage sensitive (Appendix G). A follow-up conversation with the Heritage Conservation Branch by Patrick Young (archaeologist, Golder) confirmed that no further work was required at this site and a letter from the Heritage Conservation Branch will be issued (Appendix G). Therefore, Golder did not conduct an additional assessment on this site.

6.0 CONCLUSION

Considering the Study Area is largely characterized by an anthropogenically disturbed landscape that has been extensively modified (e.g., cultivation, road/infrastructure construction and use, and occupied dwellings), the natural habitat quality has been diminished. In addition to historical and direct removal of large, inter-connected tracts of habitat, several of the remaining vegetation communities support introduced or alien species that were intentionally planted (e.g., windbreaks or hedgerows) or became established through colonization. Similar changes related to vegetation cover includes the seeding of large tracts of land to a homogenous, monoculture community comprised of agronomic forage and cereal crop species, which may be fallow during some years. Further, the existing urban neighbourhoods in proximity to the Study Area likely have direct and indirect sensory disturbance attributes, primarily associated with noise and light (e.g., artificial light can alter or disrupt habitat use by wildlife species with nocturnal and crepuscular activity patterns). Major roads, such as the highways that border the north and south boundaries of the Study Area can also function as movement barriers for small mammals, reptiles, and amphibians. These may also function as higher risk mortality zones for larger mammals, mesopredators (i.e., medium sized predators such as skunk [Procyon lotor], racoon [Mephitis mephitis], and coyote [Canus latrans]), and avian species that either need to cross the roadway to disperse to new or alternative habitat as part of flight/escape events, or that utilize the road sides for forage, browse, scavenging and reproduction, thereby making them more susceptible to vehicle collisions.





As discussed above, although the natural habitat for plants and wildlife has been extensively modified in the Study Area or is influence by surrounding land use, suitable habitat still persists for numerous species. These habitats are largely associated with the dispersed, often isolated wetland complexes. However, the lack of connectivity between the wetland patches may result in or increase the potential for local extinctions (i.e., lack of connectivity of habitats can impair recruitment, in and out migration, function as a movement/distance barrier or increase predation risk when leaving cover to travel between patches) and creation of metapopulations (i.e., small population occupying a habitat patch). In this case, the aforementioned may be more applicable to small mammals, reptiles, amphibians and invertebrates, but all are important in ecological processes such as predator-prey interactions and activity of pollinators.

The landscape that currently characterizes the Study Area appears to be mostly suited to highly mobile taxa (e.g., birds) and species that are considered habitat generalists (i.e., can utilize or adapt to a variety of habitat types or conditions); however, some of the wetlands (e.g., wetland 2024) appear to be suitable for habitat specialists (i.e., species that require specific habitat conditions such as presence of type of prey, or a host plant, soil type, water quality). In addition to birds, terrestrial species that likely frequently utilize the habitat matrix in the Study Area are mesopredators or scavenger species such as raccoon, skunk, and coyote.

As identified in Section 3.4, during the City's Neighbourhood Concept Plan process, consideration for establishing a habitat corridor that includes wetlands 2024, 2121, 2075, 2002, and 2003 or 2075 and 2024 may maintain or provide some level of habitat spatio-temporal dynamic. If this habitat corridor is rejected, the City could also consider connecting the habitat within the planned neighbourhood to habitat east, south, or north of the Project Area. An interconnected habitat of this type could provide a wildlife movement and recruitment corridor between the urban and rural settings. This may mitigate the creation of isolated habitat patches, which will otherwise mostly likely change from their current characteristics, function and process on account of a variety of urban related impacts and influences. However, it is appreciated that trying to maintain sustainable habitats in the urban planning process can be a difficult task when trying to incorporate economic and societal expectations, the latter of which may range from conservation expectations to indifference.

From a water and sediment quality perspective, the wetland ponds sampled as part of this survey appear to be fairly typical of shallow, highly productive, semi-permanent and permanent prairie pothole wetlands. Most appear to be in relatively undisturbed condition, with the exception of wetland pond 2018, where previous land use alteration adjacent to the waterbody is evident (especially in terms of altered sediment quality). Wetland ponds 2075a, 2024, and 2121 represent the most stable, least disturbed aquatic ecosystems surveyed of the 11 wetlands selected for limnology, water quality, or sediment quality sampling. This is due, for the most part, to their greater depth and relatively large surface areas compared to other wetlands in the City of Saskatoon East Sector survey area.

If the City is considering the conservation, preservation or establishment of natural areas that can be utilized as habitat patches or corridors, it is recommended that additional assessments be conducted to identify key species or habitat types that should be focused on; as well as what the expected and realistic end objectives are. If considering the maintenance or establishment of isolated habitat patches, there needs to be awareness that an important factor in which species will continue to use the patch appears to be the interactions of the patches with the surrounding habitat matrix or land use (Bierregaard and Stuffer 1997).





It also needs to be recognized that development of the Project will likely result in the permanent displacement of some wildlife species. For example, loggerhead shrikes require large open habitats for foraging and will not adapt or habituate to urban settings. As well, some wildlife displaced from the remaining habitats in the planning area that are removed, may migrate to other suitable habitat in the region, which could lead to temporal over-crowding at these alternate locations. However, alternate habitat crowding is typically observed shortly after fragmentation or removal of the habitat in the area of question, but is followed by relaxation in subsequent year (Debinski and Holt 2000).

As discussed above, habitat in the Study Area has been influenced and altered by previous land use. Nonetheless, remnant patches of useable habitat persist that are utilized by a variety of wildlife species and provide suitable growing sites for numerous plants. The persistence of biological populations to continue to inhabit patchy landscapes within an urban setting is still characterized by many unknowns and is open to debate. Albeit, research continues to enhance this knowledge and efforts should be employed to at least apply sound ecological principles as part of the planning process.





7.0 CLOSURE

We trust the above meets your present requirements. If you have any questions or require additional details, please contact the undersigned.

GOLDER ASSOCIATES LTD.

Mark Ealey, B.Sc.

Associate, Senior Ecologist/Reclamation Specialist

DAW/BW/FA/BCME/Idmg

n:\active\2011\1361\11-1361-0051 east sector natural area september 2, 2011.docx





8.0 LITERATURE CITED

- Alberta Fish and Wildlife. 1991. Alberta's Threatened Wildlife. Northern Leopard Frog. Edmonton, Alberta.
- Alberta Sustainable Resource Development. 2003. Status of the Northern Leopard Frog (*Lithobates pipiens*) in Alberta, Update 2003. Alberta Sustainable Resource Development, Fish and Wildlife Division, and Alberta Conservation Association. Wildlife Status Report No. 9 (Update 2003). Edmonton, Alberta. 61 pp.
- Bierregaard, R.O., Jr and P.C. Stouffer. 1997. Understory birds and dynamic habitat mosaics in Mazonian rainforests. Pages 138–156 in W.F. Laurance and R.O. Bierragaard, editors. Tropical forest remnants; the ecology, conservation, and management of fragmented communities, University of Chicago Press. Chicago.
- Canadian Council of Ministers of the Environment. 2007. Canadian Water Quality Guidelines for the Protection of Aquatic Life: Summary Table. Update December 2007. In: Canadian Environmental Quality Guidelines, 2007, Canadian Council of Ministers of the Environment, Winnipeg.
- Canadian Council of Ministers of the Environment. 2001. Canadian Water Quality Guidelines for the Protection of Aquatic Life: Arsenic. Updated. In: Canadian Environmental Quality Guidelines, 1999, Canadian Council of Ministers of the Environment, Winnipeg.
- Canadian Council of Ministers of the Environment. 2000. Canadian Water Quality Guidelines for the Protection of Aquatic Life: Ammonia. In: Canadian Environmental Quality Guidelines, 2000, Canadian Council of Ministers of the Environment, Winnipeg.
- Committee on the Status of Endangered Wildlife in Canada. 2011. Canadian Species at Risk Website. http://www.cosewic.gc.ca/rpts/Detailed Species Assessments e.pdf (accessed August 2011).
- Debinski, D.M. and R.D. Holt. 2000. A survey and overview of Habitat Fragmentation Experiment. Conservation Biology, Pages 342–355. Vol. 14, No. 2, April 2000.
- Ealey, M. 2011. Associate, Senior Ecologist/Reclamation Specialist, Golder Associates Ltd. Saskatoon, Saskatchewan. Personal Communications.
- Environment Canada. 2000. Upper Assiniboine River Basin Study. Main Report, November 2000. 125 pp plus appendices.
- Flora of North America. 2011. Website: http://fna.huh.harvard.edu/ (accessed August 2011).
- Fusco, Terry. 2011a. Senior Planner, Future Growth Section, Planning and Development Branch, City of Saskatoon. Telephone conversation July 22, 2011.
- Fusco, Terry. 2011b. Senior Planner, Future Growth Section, Planning and Development Branch, City of Saskatoon. Telephone conversation August 30, 2011.
- Godfrey, W.E. 1986. The Birds of Canada. National Museum of Canada. 595 pp.
- Harms, V.L. 2003. Checklist of the Vascular Plants of Saskatchewan and the Provincially and Nationally Rare Native Plants of Saskatchewan. University Extension Press, Saskatoon. 328 pp.





- Harms, V.L., P.A. Ryan, and J.A. Haraldson. 1992. The Rare and Endangered Native Vascular Plants of Saskatchewan. Prepared for the Saskatchewan Natural History Society. University of Saskatchewan. Saskatchewan.
- Nalco Chemical Company. 1997. Alkalinity Relationships in Water Chemistry. Website: http://www.onlinewater treatment.com/literature/Nalco/docs/Tf-084.pdf (accessed August 2011).
- Nature Saskatchewan. 2002. Birds of the Saskatoon Area. Saskatoon Nature Society. Edited by A.L. Leighton, J. Hay, C.S. Houston, J.F. Roy, and S. Shadick. No. 5, Manley Callin Series, Special Publication No. 23. Published by Saskatchewan Natural History Society, Regina, Saskatchewan.
- Saskatchewan Conservation Data Centre. 2011. Website: http://gisweb1.serm.gov.sk.ca/imf/imf.jsp?config=http://gisweb1.serm.gov.sk.ca/imf/sk/sites/Wildlife/Wildlife.xml (accessed July 2011).
- Saskatchewan Environment. 2006. Surface Water Quality Objectives Interim Edition. EPB 356. 9 p.
- Saskatchewan Environment. 2003. Activity Restrictions for Sensitive Species in Saskatchewan.
- Smith, A.R. 1996. Atlas of Saskatchewan Birds. Special Publication No. 22. Environment Canada, Nature Saskatchewan.
- Stantec Consulting Ltd. 2010. City of Saskatoon East Sector Fall Vegetation and Wildlife Survey. Prepared for City of Saskatoon. File No. 1132-53673. November 2010
- Stewart, R.E. and H.A. Kantrud. 1972. Vegetation of Prairie Potholes, North Dakota, in Relation to Quality of Water and Other Environmental Factors. Geological Survey Professional Paper 585-D. Prepared by the U.S. Bureau of Sport Fisheries and Wildlife, in collaboration with the U.S. Geological Survey. 46 p.
- Stewart, R.E. and H.A. Kantrud. 1971. Classification of natural wetlands and lakes in the glaciated prairie region. Resource Publication 92. Bureau of Sport Fisheries and Wildlife, U.S. Fish and Wildlife Service, Washington, D.C. Jamestown, ND: Northern Prairie Wildlife Research Center Online. http://www.npwrc.usgs.gov/resource/wetlands/wetlandlake/index.htm (Version 16APR1998).
- Wapple, R. 1999. Wildlife Utilization of the Upper Assiniboine River Basin (UARB): Presence, Abundance and Value. Prepared for Wetlands Committee, Upper Assiniboine River Basin Study. March 1999. 100 pp.
- Weidl, D.A. 2011. Wildlife Specialist, Golder Associates Ltd. Saskatoon, Saskatchewan. Persona Communications.





APPENDIX A

Photoplates





Photo 1: Engelmann's Rush located in wetland 2006 in NW 21-36-4 W3M.



Photo 2: Narrow leaved water plantain in wetland 2024 in NE 30-36-4 W3M.





Photo 5: Drying mud flat on northend of wetland 2024 location of four provincially tracked plant species.



Photo 6: Permanent wetland 2121 in SW 32-36-4 W2M.





Photo 3: Loggerhead shrike at the southeast corner of the Study Area in NW 16-36-4 W3M.



Photo 4: Ring-billed gull, willet, and duck brood at a Class 5 wetland.





APPENDIX B

List of Plants Observed within the Study Area





Common Name	Scientific Name	Common Name	Scientific Name
Common yarrow	Achillea millefolium	June grass	Koeleria macrantha
Crested wheatgrass	Agropyron cristatum	Bluebur	Lappula occidentalis
Northern bentgrass	Agrostis scabra	Peppergrass	Lepidium densiflorum
Redtop	Agrostis stolonifera	Black medick	Medicago lupulina
Narrow leaved water plantain	Alisma gramineum	Alfalfa	Medicago sativa
Common water plantain	Alisma trivale (previously Alisma plantago-aquatica)	White sweet clover	Melilotus alba
Water foxtail	Alopecurus aequalis	Yellow sweet clover	Melilotus officinalis
Redroot pigweed	Amaranthus retroflexus	Wild mint	Mentha arvensis
Saskatoon	Amelanchier alnifolia	Green needle grass	Nassella viridula
Pygmy flower	Androsace septentrionalis	Western wheatgrass	Pascopyrum smithii
Canada anemone	Anemone canadensis	Water smartweed	Persicaria amphibia
Silverweed	Argentina anserina	Pale smartweed	Persicaria lapathifolia
Plains wormwood	Artemisia campestris	Common reedgrass	Phragmites australis
Pasture sage	Artemisia frigida	Reed canary grass	Phalaris arundinacea
Prairie sage	Artemisia ludoviciana	Moss phlox	Phlox hoodii
Hooker's oatgrass	Avenula hookeri	White spruce	Picea glauca
Wild oats	Avena fatua	Spruce (planted horticultural varieties)	Picea species
Russian pigweed	Axyris amaranthoides	Scotch pine (planted)	Pinus species
American sloughgrass	Beckmannia syzigachne	Popcorn flower	Plagiobothrys scouleri
Tall beggar's tick	Bidens frondosa	Common plantain	Plantago major
Blue grama grass	Bouteloua gracilis	Kentucky bluegrass	Poa pratensis
Canola	Brassica rapa	Balsam poplar	Populus balsamifera
Fringed brome	Bromus ciliatus	Plains cottonwood	Populus deltoides
Smooth brome	Bromus inermis	Trembling aspen	Populus tremuloides
Northern reedgrass	Calamagrostis stricta	Hybrid poplars (Horticultural)	Populus species
Creeping bellflower	Campanula rapunculoides	Rough cinquefoil	Potentilla norvegica
Harebell	Campanula rotundifolia	Chokecherry	Prunus virginiana
Shepherd's purse	Capsella bursa-pastoris	Nuttall's alkali grass	Puccinellia nuttalliana
Caragana	Caragana arborescens	Crocus	Pulsatilla patens
Nodding thistle	Carduus nutans	Seaside buttercup	Ranunculus cymbalaria
Thread leaf sedge	Carex filifolia	Long headed prairie coneflower	Ratibida columnifera
Sun loving sedge	Carex pensylvanica	Blunt leaved yellow cress	Rorippa curvipes var. truncata
Field chickweed	Cerastium arvense	Prickly rose	Rosa acicularis
Lamb's quarters	Chenopodium album	Prairie rose	Rosa arkansana
Saline goosefoot	Chenopodium glaucum var. salinum	Wood's rose	Rosa woodsii
Canada thistle	Cirsium arvense	Western dock	Rumex occidentalis
Pale comandra	Comandra umbellata	Arum leaved arrowhead	Sagittaria cuneata





Horseweed Red osier dogwood Flixweed Inland saltgrass Barnyard grass Wolf willow	Conyza canadensis Cornus sericea ssp. stolonifera Descurainia sophia Distichlis spicata var. stricta Echinochloa crusgalli	Willow species Russian thistle Soft stem bulrush Spangletop	Salix species Salsola kali Schoenoplectus tabernaemontani
Flixweed Inland saltgrass Barnyard grass	Descurainia sophia Distichlis spicata var. stricta	Soft stem bulrush	Schoenoplectus
Inland saltgrass Barnyard grass	Distichlis spicata var. stricta		
Barnyard grass	stricta	Spangletop	
	Echinochloa crusgalli	I .	Scolochloa festucacea
Wolf willow		Prairie clubmoss	Selaginella densa
VVOII WIIIOW	Elaeagnus commutata	Green foxtail	Setaria viridis
Needle spikerush	Eleocharis acicularis	Thorny buffaloberry	Shepherdia argentea
Engelmann's spikerush	Eleocharis engelmannii	Tumbling mustard	Sisymbrium altissimum
Creeping spikerush	Eleocharis palustris	Blue eyed grass	Sisyrinchium montanum
Quackgrass	Elymus repens	Water parsnip	Sium suave
Northern wheatgrass	Elymus lanceolatus var. lanceolatus	Canada goldenrod	Solidago canadensis
Slender wheatgrass	Elymus trachycaulus ssp. subsecundus	Perennial sowthistle	Sonchus arvensis
Awned wheatgrass	Elymus trachycaulus ssp. trachycaulus	Prickly sowthistle	Sonchus asper
Common horsetail	Equisetum arvense	Bur reed	Sparganium species
Northern willowherb	Epilobium ciliatum	Narrow leaved meadowsweet	Spiraea alba
Prairie rocket	Erysimum capitatum var. capitatum	Large duckweed	Spirodela polyrrhiza
Wallflower	Erysimum inconspicum	Western snowberry	Symphorocarpos occidentalis
Rough fescue	Festuca halli	Smooth aster	Symphyotrichum laeve
Wild strawberry	Fragaria virginiana	Many white flowered aster	Symphyotrichum ericoides
Blanket-flower	Gaillardia aristata	Common lilac	Syringa vulgaris
Northern bedstraw	Galium boreale	Dandelion	Taraxacum officinale
Three flowered avens	Geum triflorum	Goldenbean	Thermopsis rhombifolia
Tall baby's breath	Gypsophila paniculata	Stinkweed	Thlaspi arvense
Needle and thread	Hesperostipa commata	Goat's beard	Tragopogon dubius
Western porcupine grass	Hesperostipa curtiseta	Wheat	Triticum aestivum
	Heuchera richardsonii	Clover	Triflorum species
Foxtail barley	Hordeum jubatum	Narrow leaved cattail	Typha angustifolia
Barley	Hordeum vulgare	Common cattail	Typha latifolia
Himalayan impatiens	Impatiens glandulifera	American elm	Ulmus americana
	Juncus balticus	Siberian elm	Ulmus pumila
Toad rush	Juncus bufonius	Stinging nettle	Urtica dioica
Rush	Juncus species	American vetch	Vicea americana
Kochia	Kochia scoparia		





APPENDIX C

Habitat Descriptions and Listed Plant and Wildlife Species Observed During the Summer 2011 Field Assessment





Locations of Federal and Provincial Listed Plant and Wildlife Species Observed Within the East Sector Natural Area

Common Name	Colontific Name	Londlossian	UTM (NAD	83, Zone 13)
Common Name	Scientific Name	Land Location	Easting	Northing
Leggerhand chuite	Lanius ludovicianus	NW 16-34-04 W3M	395486	5773275
Loggerhead shrike	excubitorides	SW 20-36-04 W3M	393898	5774091
		SW 32-36-04 W3M	394487	5776610
Harmad araba	Dodinana avvitus	NE 19-36-04 W3M	393587	5774784
Horned grebe	Podiceps auritus	SE 29-36-04 W3M	394711	5775103
		SE 30-36-04 W3M	393575	5775588
		SE 30-36-04 W3M	393575	5775588
		NW 27-36-04 W3M	397053	5775834
Barn swallow	Hirundo rustica	NE 17-36-04 W3M	395486	5773275
		SW 29-36-04 W3M	392953	5775334
		SE 32-36-04 W3M	394367	5774915
Narrow leaved cattail	Tunbo anguatifalia	SW 21-36-04 W3M	395392	5774024
Narrow leaved cattail	Typha angustifolia	NW 29-36-04 W3M	394255	5776569
Narrow leaved water plantain	Alisma gramineum	NE 30-36-04 W3M	393232	5775790
Engelmenn's anilyawah		NW 21-36-04 W3M	395742	5774827
Engelmann's spikerush	Eleocharis engelmannii	NE 30-36-04 W3M	393232	5775790
Diunt leaved velley areas	Rorippa curvipes var.	NW 29-36-04 W3M	394231	5776650
Blunt leaved yellow cress	truncata	NE 30-36-04 W3M	393232	5775790
Tall beggar's tick	Bidens frondosa	NE 30-36-04 W3M	393232	5775790





Quarter Section	Land Use	Description (Stantec 2010)	2011 Assessment
NE 17-36-4 W3M	Cropland	Cropland interspersed with wetlands, which have a cover type of foxtail barley, cattails, and dock species.	A barn swallow was observed over the road near wetland 2000.
NE 19-36-4 W3M	Tame Pasture	Tame pasture on the outskirts of the City, which looks to have been unoccupied for several years. Undeveloped portion of the quarter section consists of small shrubs and a wetland surrounded by cattails.	An adult horned grebe was observed in wetland 2018 on July 23, 2011.
NE 20-36-4 W3M	Cropland	Cropland with two farmyards surrounded by mature treed shelterbelts. The west half has several wetlands surrounded by mature trembling aspen and a wetland directly adjacent to the high grade gravel road, which consists of trembling aspen, willows, and cattails.	Potential nesting and perch sites for raptors, no raptors observed in the area; no listed species seen.
NW 20-36-4 W3M	Cropland	Cropland with wetlands surrounded by trembling aspen and willows interspersed throughout the quarter section.	No listed species seen.
SE 20-36-4 W3M	Cropland	Cropland with two farmyards located in the east central portion of the quarter section. The farmyards are surrounded by mature poplar shelterbelt. A large wetland covers most of the northeast portion of the quarter section. Cattails, bulrush and dock present. Mature trees and shrubs line the west side of the large wetland and the shelterbelts from the farmyards line the north and south sides	An adult loggerhead shrike was observed hunting in the southeast corner of this quarter on July 31, 2011. Fledged young were observed in treed hedgerow in NW 16-36-4 W3M.
NE 21-36-4 W3M	Cropland	Cropland with a mature caragana shelterbelt located on the west side of the quarter section.	No raptors or loggerhead shrikes observed; however, the caragana hedgerows could provide nesting habitat for loggerhead shrikes.
NW 21-36-4 W3M	Cropland	Cropland with a shelterbelt of American elm and shrub species including lilacs located along the south side of the quarter section. Also, along the south portion of the quarter section is an old farmyard with a shelterbelt of trees and a row of shrubs on the east portion of the quarter section.	Although no listed species were observed on this quarter, the shelterbelts could provide nesting habitat for loggerhead shrike especially since shrikes were found in the adjoining quarter section in SW 21-36-4 W3M. Engelmann's spikerush was historically documented in the quarter section and was relocated during the 2011 field survey along the north end of wetland 2006. Plants located in the transition zone between the ring of sloughgrass and center of common water plantain.





Quarter Section	Land Use	Description (Stantec 2010)	2011 Assessment
SW 21-36-4 W3M	Cropland	Cropland with a hedgerow of shrubs and poplars bordering south side. A large wetland existing in the north half with a shelterbelt of American elm and shrub species bordering the north side of the quarter section and a large tree on the south side of the quarter section. Cattails and bulrushes border the wetland.	Loggerhead shrikes were observed in the east-west hedgerow between SW 21-36-4 W3M and NW 16-36-4 W3M. Narrow leaved cattail was observed as established clumps within the common cattail band surrounding wetland 2003.
NW/SW 27-36-4 W3M	Hayland/Cropland	North half consists of hayland and the south half of cropland. A large wetland located in the north half of the quarter section	Six barn swallows were observed flying over the road and wetland 7052 on July 31, 2011. The birds likely nested in a building at the yard to the west.
NE 28-36-4 W3M	Cropland	Cropland with a farmyard located in the southeast corner that is surrounded by a mature tree shelterbelt. Wetland in the NW 27-36-4 W3M extends into this quarter section and is surrounded by shrub species.	No listed wildlife species observed.
NW 28-36-4 W3M	Cropland	Cropland with wetlands interspersed throughout the quarter section. Some wetlands were surrounded by trembling aspen and willows, while others were surrounded by cattails.	No listed wildlife species observed.
NE 29-36-4 W3M	Cropland	Cropland with multiple treed wetlands throughout including a large one extending into the south portion of the quarter section.	No listed wildlife species observed.
NW 29-36-4 W3M	Cropland	Cropland with multiple small wetlands surrounded by cattails.	No listed wildlife species observed. Narrow leaved cattail was observed as established clumps within the common cattail band surrounding wetland 2121. Blunt leaved yellow cress observed in open area between crop and wet margin of wetland 2121.
SE 29-36-4 W3M	Cropland	Cropland with a large wetland that has an open expanse of water. Multiple trees and shrubs surround the wetland. A farm yard in the southeast corner with a few pine trees.	An adult horned grebe was observed at wetland 2075 on July 23, 2011.
SW 29-36-4 W3M	Industrial/Commercial	South portion of the quarter section is industrial businesses; however, a large wetland is located just north with a large expanse of water. The northern portion of the quarter section consists of a dog park and a snow drop off area. Trembling aspen tree patches present.	A barn swallow was observed flying over the City Yard on August 8, 2011. The bird likely nested in buildings in the yard.





Quarter Section	Land Use	Description (Stantec 2010)	2011 Assessment
NE 30-36-4 W3M	Cropland	Cropland with a large wetland extending into the south portion of the quarter section. The quarter section also includes multiple smaller wetlands surrounded by trees and shrubs.	No listed wildlife species observed. Engelmann's spikerush, narrow leaved water plantain, blunt leaved yellow cress, and tall beggar's tick were observed in the drying mudflat on the north end of wetland 2024.
NW 30-36-4 W3M	Cropland	Cropland with multiple wetlands throughout the quarter section with cattails, dock, trembling aspen, and willows present.	No listed wildlife species observed.
SE/SW 30-36-4 W3M	Cropland	Cropland with weedy species and multiple wetlands which range from being surrounded by cattail species and dock to one surrounded by trees and shrubs. The north half of SE 30-36-4 W3M consists of a large wetland.	A barn swallow was observed flying over wetland 2162 on August 17, 2011. Four horned grebes were seen swimming on wetland 2024 on August 4, 2011.
SE 32-36-4 W3M	Cropland	Cropland with a large grassy wetland in the north portion of the quarter section which extends to a treed wetland surrounded by mature trees and shrubs (trembling aspen and willow). Several smaller wetlands are located throughout this quarter sections surrounded by cattails. A farmyard is situated in the southern portion of the quarter section surrounded by a mature treed shelterbelt.	No listed wildlife species observed.
SW 32-36-4 W3M	Hayland/Cropland	Hayland/cropland with a farmyard located in the south portion of the quarter section with a mature treed shelterbelt consisting of poplar trees and other coniferous and deciduous species. Large wetland in middle of quarter section. One coniferous tree located next to grid road.	No listed wildlife species observed. An adult Swainson's hawk was observed perched on a piece of equipment on July 31, 2011; however, no nest was observed in the area.
NE 33-36-4 W3M	Cropland	Cropland with multiple grassy wetlands surrounded mostly by cattails. The wetlands located in the northeast corner of the quarter section contained water.	No listed wildlife species observed.
NW 33-36-4 W3M	Cropland	Cropland with multiple wetlands throughout the quarter section. A farmyard with a mature tree shelterbelt is located in the north portion of the quarter section.	No listed wildlife species observed.
NW 34-36-4 W3M	Cropland	Cropland with two highly disturbed wetlands, with cattails and grasses but no trees or shrubs surrounding it. A wetland in the northwest quarter had visible water.	No listed wildlife species observed. According to the Google Earth imagery there is an area of trees and potentially native grassland located south of the yard site that was not mentioned in the initial 2010 survey.





Quarter Section	Land Use	Description (Stantec 2010)	2011 Assessment
SW 34-36-4 W3M	Cropland	Cropland with a farmyard located in the south east corner of the quarter section surrounded by a mature tree shelterbelt.	According to the Google Earth imagery an area of pasture with trees, shrubs, and potentially native grassland is located on the east half of the quarter section; however, this area was not mentioned in the initial 2010 survey.
NW 3-37-4 W3M	Cropland	Cropland with a large wetland complex on the westside with cattails, bulrush and willows. The wetland had visible standing water. Between the wetland and the road is uncultivated and consists of grass species	No listed wildlife species observed.
SE 4-37-4 W3M	Cropland	Cropland with a large complex of trembling aspen groves along the east side of the quarter section. A large wetland is located in the southeast corner with an open expanse of water. Wetland is surrounded by trees and shrubs. A farmyard is located just north from the large wetland and is surrounded by mature poplar trees and a trembling aspen grove. Multiple wetlands throughout the quarter section.	No listed wildlife species observed.
SW 4-37-4 W3M	Cropland	Cropland with multiple small wetlands. Wetlands most likely surrounded by cattails with no tree of shrub species.	No listed wildlife species observed.
NE 5-37-4 W3M	Cropland	In the northeast corner of the quarter section a set of towers is present on weedy land with dock, sow thistle, and grasses. This quarter is directly south from a native prairie sections and it is possible for this grassy area to contain native prairie species. The rest of the quarter is crop land with not visible wetlands or tree patches	No listed wildlife species observed.
SE 5-37-4 W3M	Cropland	Cropland with a wetland, which extends through the central portion of the quarter section. This wetland appears to contain vegetation and a good possibility of native vegetation species.	No listed wildlife species observed.
NE 8-37-4 W3M	Native Prairie	Native prairie with a large trembling aspen tree patch. Visible vegetation included goldenrod, thistle, and multiple native grass species. Several shrub patches are also scattered throughout.	No listed wildlife species observed. There is a historical documented occurrence for crowfoot violet in this section; however, the exact location is not known. The August survey was conducted too late in the season to identify this plant species; a survey for this species is best conducted in the late spring/early summer (late May-early June) when it is in bloom.





Quarter Section	Land Use	Description (Stantec 2010)	2011 Assessment
NW 8-37-4 W3M	Cropland	Cropland with two wetlands in the west portion of the quarter section, reedgrass and cattail present. No trees or shrubs are present in the quarter section.	No listed wildlife species observed. While the historical documented occurrence for crowfoot violet and smooth rose overlap this quarter section, given the lack of native habitat neither species is likely to be present in the quarter. The historical description indicates that smooth rose was found around the margin of an aspen bluff.
SE 8-37-4 W3M	Native Prairie	Native Prairie with small patches of shrubs and trees. Vegetation species identified include western snowberry, goldenrod a wheatgrasses.	No listed wildlife species observed. A historical occurrence for crowfoot violet is documented in this section. The August survey was conducted too late to identify this plant species, a survey for this species is best conducted in the late spring/early summer (late May/early June) when it is in bloom.
SW 8-37-4 W3M	Cropland	Cropland with no visible wetlands or tree patches.	No listed wildlife species observed. There is a historical documented occurrence for crowfoot violet somewhere in this section; however, given the lack of native prairie habitat it is unlikely that this species would be present. Blunt leaved yellow cress is documented from this quarter section; it is possible for this species to occur in drying mud areas of depressions or low lying flats left fallow at the time of seeding due to wet conditions.





APPENDIX D

Wildlife Species Observed at Selected Wetlands and at Kernen Prairie





Wetlands 2013 - 2084

SPECIES SCIENTIFIC NAME Company Company	Wellanus 2013 - 200	<u>.</u>	1																	1													_	
Fleet billed Grabe	SPECIES	SCIENTIFIC NAME	2013	2015	2018	2019	2021	2020	2037	2038	2040	2009	2075	2079	2080	2082	Kernen Prairie	7037	2025	2024	2031	2033	2052	2051	2050	2049	2104	7092	2105	2106	2136	2122	2084	TOTAL
Homed Grebe Poddeps surfrus	*Wetland Classification		4	5	5	4	3	4	2	3	4	3	5	2	2	1	-	1	4	5	4	3	2	4	2	3	2	2	4	2	5	5	5	
Resinecked Getable Policeps gringgena	Pied-billed Grebe	Podilymbus podiceps	Х	Х	Х															Х	Х													5
Eared Grobe Pockcops nigrocalis	Horned Grebe	Podiceps auritus			х								х							х														3
Great Blue Horon Ardes herodiss	Red-necked Grebe	Podiceps grisegena											Х							Х											Х			3
Canada Goose Branta canadensis	Eared Grebe	Podiceps nigricollis											Х							Х												Х		3
American Wigeon Ansa strepara Ansa strep	Great Blue Heron	Ardea herodias											х																					1
American Wigeon Anas americana	Canada Goose	Branta canadensis											х							х														2
Mallard Anas platyrhychos x x x x x x x x x	Gadwall	Anas strepera											Х							Х														2
Blue-winged Teal Anas disors X	American Wigeon	Anas americana											Х																					1
Northern Shoveler Anas clypeata	Mallard	Anas platyrhychos		Х									Х							Х													Χ	4
Canvasback Aythya valisineria	Blue-winged Teal	Anas disors	х						х				Х							Х											х		Χ	6
Redhead Aythya americana	Northern Shoveler	Anas clypeata											х							Х	х													3
Lesser Scaup	Canvasback	Aythya valisineria											Х							Х						х						Х	Χ	5
Ruddy Duck Oxyura jamaicensis x x x	Redhead	Aythya americana																		Х														1
Swainson's Hawk Buteo swainsoni	Lesser Scaup	Aythya affinis											х																					1
American Kestrel Falco sparverius	Ruddy Duck	Oxyura jamaicensis	х	Х									х							Х	х										х			6
Sora	Swainson's Hawk	Buteo swainsoni																				Х												1
American Coot Fulica americana x	American Kestrel	Falco sparverius															Х																	1
Killdeer Charadrius vociferus x x x x 3 Greater Yellowlegs Tringa melanoeuca x	Sora	Porzana carolina		Х	х								х									Х				х								5
Greater Yellowlegs Tringa melanoeuca x	American Coot	Fulica americana	х	Х	х	х		х	х				х						Х	Х	х	Х	х	Х	х	х				х	х	х	Χ	19
Lesser Yellowlegs Tringa flavipes 1 Spotted Sandpiper Actitus macularia x Wilson's Snipe Gallinago gallinago x Franklin's Gull Larus pipixcan x Ring-billed Gull Larus delawarensis x Black Tern Chlidonias niger x x Mourning Dove Zenaida macroura x Northern Flicker Colaptes auratus 1	Killdeer	Charadrius vociferus									Х									х									Х					3
Spotted Sandpiper Actitus macularia x x x x 2 Wilson's Snipe Gallinago gallinago x x x x x x 1 Franklin's Gull Larus pipixcan x x x x x x x 1 Ring-billed Gull Larus delawarensis x x x x x x x 1 Black Tern Chlidonias niger x x x x x x x x x x 7 Mourning Dove Zenaida macroura x	Greater Yellowlegs	Tringa melanoeuca						Х												х														2
Wilson's Snipe Gallinago gallinago x 1 Franklin's Gull Larus pipixcan X 1 Ring-billed Gull Larus delawarensis X X Black Tern Chlidonias niger X X Mourning Dove Zenaida macroura X X Northern Flicker Colaptes auratus X	Lesser Yellowlegs	Tringa flavipes																		Х														1
Franklin's Gull Larus pipixcan 1 Ring-billed Gull Larus delawarensis 0	Spotted Sandpiper	Actitus macularia											Х							Х														2
Ring-billed Gull Larus delawarensis Image: Control of the control of	Wilson's Snipe	Gallinago gallinago						х																										1
Black Tern Chlidonias niger x <td>Franklin's Gull</td> <td>Larus pipixcan</td> <td></td> <td>х</td> <td></td> <td>1</td>	Franklin's Gull	Larus pipixcan																		х														1
Mourning Dove Zenaida macroura x 1 Northern Flicker Colaptes auratus x 1	Ring-billed Gull	Larus delawarensis																		Х														1
Northern Flicker Colaptes auratus 1	Black Tern	Chlidonias niger		х	Х	х		Х					х						х	х														7
	Mourning Dove	Zenaida macroura						Х																										1
	Northern Flicker	Colaptes auratus																		х														1
Eastern Kingbird Tyrannus tyrannus x x x x x x x x 5	Eastern Kingbird	Tyrannus tyrannus										Х	Х						Х	Х					х									5
Black-billed Magpie Pica hudsonia x x x x x x x 6	Black-billed Magpie	Pica hudsonia	х									Х					х			х	х				х									6





SPECIES	SCIENTIFIC NAME	2013	2015	2018	2019	2021	2020	2037	2038	2040	2009	2075	2079	2080	2082	Kernen Prairie	7037	2025	2024	2031	2033	2052	2051	2050	2049	2104	7092	2105	2106	2136	2122	2084	TOTAL
*Wetland Classification		4	5	5	4	3	4	2	3	4	3	5	2	2	1	-	1	4	5	4	3	2	4	2	3	2	2	4	2	5	5	5	
Purple Martin	Progne subis			Х																													1
Barn Swallow	Hirundo rustica																		X														1
Marsh Wren	Cistothorus palustris		Х	Х	Х																												3
European Starling	Sturnus vulgaris										Х																						1
Common Yellowthroat	Geothlypis trichas				Х	Х																											2
Clay-coloured Sparrow	Spizella pallida		Х	Х			Х	х			х					х																	6
Savannah Sparrow	Passerculus sandwichensis															х																	1
Song Sparrow	Melospiza melodia	Х	Х				Х				Х											Х			Х						Х	Х	8
Red-winged Blackbird	Agelaius phoeniceus	Х	Х			Х	Х	Х	Х	Х		Х		Х					Х		Х							Х			Х	Х	14
Western Meadowlark	Sturnella neglecta						Х	х																									2
Yellow-headed Blackbird	Xanthocephalus xanthocephalus				х	х	х			х		х																					5
Common Grackle	Quiscalus quiscula									Х																							1
American Goldfinch	Carduelis tristis		х																					Х									2
House Sparrow	Passer domesticus		Х																														1
Muskrat	Ondatra zibethicus	х	х	х																										х			4
Thirteen-lined ground squirrel	Spermophilus tridecemlineatus	х																															1
Western Plains Garter Snake	Thamnophis radix haydeni															х									х								2
Wood Frog	Rana sylvatica						Х																										1
TOTAL NUMBER OF S	PECIES	9	13	9	5	3	11	5	1	4	5	20	0	1	0	5	0	3	25	5	4	2	1	4	4	0	0	2	1	5	5	7	

^{*}Following Stewart and Kantrud (1971).


BOLD = listed species (COSEWIC 2011).





Wetlands 2107 - 2160

Wetlands 2107 - 2160	<u>'</u>							,																									
SPECIES	SCIENTIFIC NAME	2107	2109	7053	7052	7047	2006	2005	2004	2002	2003	2010	2000	2034	2166	2028	2121	2156	2157	2158	7038	2115	7035	2114	2116	2117	2118	2165	2164	2163	2162	2160	TOTAL
*Wetland Classification		2	1	2	5	1	1	1	1	5	5	2	3	5	2	4	5	4	5	1	2	2	4	1	1	1	1	2	2	2	3	2	
Pied-billed Grebe	Podilymbus podiceps										х			х			Х																3
Horned Grebe	Podiceps auritus																х																1
Red-necked Grebe	Podiceps grisegena									х							Х																2
Eared Grebe	Podiceps nigricollis				х												Х		х														3
Canada Goose	Branta canadensis																Х																1
Gadwall	Anas strepera																	х													Х		2
American Wigeon	Anas americana																		Х														1
Mallard	Anas platyrhychos				х					х				х	Х		Х	Х	Х												Х		8
Blue-winged Teal	Anas disors			Х	Х						Х			Х			Х	Х	Х												Х		8
Northern Shoveler	Anas clypeata			Х	Х						Х							Х	Х														5
Green-winged Teal	Anas crecca																	Х															1
Canvasback	Aythya valisineria				х					х							Х										х						4
Redhead	Aythya americana				х									х																			2
Ruddy Duck	Oxyura jamaicensis				х					х				х			Х	х													Х		6
Northern Harrier	Circus cyaneus																														Х		1
Cooper's Hawk	Accipiter cooperii															х																	1
Swainson's Hawk	Buteo swainsoni																Х																1
Gray Partridge	Perdix perdix								Х																								1
Sora	Porzana carolina					х											Х		х	х	Х				х	х	х					Х	9
American Coot	Fulica americana			Х	х		х			х	х	Х		х	Х		Х	х	х				Х								Х		13
Killdeer	Charadrius vociferus									х				х			Х																3
Greater Yellowlegs	Tringa melanoeuca																	х														х	2
Solitary Sandpiper														Х																			1
Willet	Catoptrophorus semipalmatus									х																							1
Red-necked Phalarope	Phalaropus lobatus				Х																												1
Franklin's Gull	Larus pipixcan																														Х		1
Ring-billed Gull	Larus delawarensis										Х																						1
Black Tern	Chlidonias niger									Х	Х			х			х		х														5
Downy Woodpecker	Picoides pubescens																Х																1
Western Kingbird	Tyrannus verticalis									Х																							5
Eastern Kingbird	Tyrannus tyrannus				Х					Х				х											Х								4







SPECIES	SCIENTIFIC NAME	2107	2109	7053	7052	7047	2006	2005	2004	2002	2003	2010	2000	2034	2166	2028	2121	2156	2157	2158	7038	2115	7035	2114	2116	2117	2118	2165	2164	2163	2162	2160	TOTAL
*Wetland Classification		2	1	2	5	1	1	1	1	5	5	2	3	5	2	4	5	4	5	1	2	2	4	1	1	1	1	2	2	2	3	2	
Loggerhead Shrike	Lanius Iudovicianus												X																				1
Black-billed Magpie	Pica hudsonia																Х	Х			Х				Х								4
American Crow	Corvus brachyrhynchos																	Х															1
Purple Martin	Progne subis																										Х						1
Barn Swallow	Hirundo rustica				х								х																		х		3
Marsh Wren	Cistothorus palustris																										х						1
Gray Catbird	Dumetella carolinensis																								х								1
Cedar Waxwing	Bombycilla cedrorum										Х						х																2
Common Yellowthroat	Geothlypis trichas													х					х												х	Х	4
Clay-coloured Sparrow	Spizella pallida													Х					х		Х	Х					Х	Х			Х		7
Unknown sparrow																													Х				1
Savannah Sparrow	Passerculus sandwichensis							х																x									2
Song Sparrow	Melospiza melodia				х									Х			Х		Х	Х	Х				Х						х		8
Red-winged Blackbird	Agelaius phoeniceus					х					Х				х		х										х				х		6
American Goldfinch	Carduelis tristis				х										х		х										х				х		5
House Sparrow	Passer domesticus																х																1
Muskrat	Ondatra zibethicus									х				Х						х	Х	Х											5
Wood Frog	Rana sylvatica														Х																		1
TOTAL NUMBER OF SE	PECIES	0	0	3	13	2	2	1	1	11	8	1	2	14	5	2	21	10	11	3	5	2	1	1	5	1	7	1	1	0	13	3	

^{*}Following Stewart and Kantrud (1971).

BOLD = COSEWIC (2011) listed species.





APPENDIX E

Wetland Classification (Stewart and Kantrud 1971)



Northern Prairie Wildlife Research Center

Home About NPWRC

Our Science Staff

taff Employment

Contacts

Common Questions

About the Site

Classification of Natural Ponds and Lakes in the Glaciated Prairie Region

Major Classes of Natural Ponds and Lakes

Seven major classes of wetlands in natural basins are recognized on the basis of ecological differentiation. Each class is distinguished by the vegetational zone occurring in the central or deeper part and occupying 5 percent or more of the total wetland area being classified. The plant species characteristic of these classes are listed in appendix A. The classes are designated as follows:

Class I-ephemeral ponds.

The wetland-low-prairie zone dominates the deepest part of the pond basin. A pond of this class is illustrated in plate 1.

Class II-temporary ponds.

The wet-meadow zone dominates the deepest part of the wetland area. A peripheral low-prairie zone is usually present. Ponds of this class are illustrated in plates 2 to 5.

Class III-seasonal ponds and lakes.

The shallow-marsh zone dominates the deepest part of the wetland area. Peripheral wet-meadow and low-prairie zones are usually present. Ponds of this class are illustrated in plates 6 to 12.

Class IV-semipermanent ponds and lakes.

The deep-marsh zone dominates the deepest part of the wetland area. Shallow-marsh, wet-meadow, and low-prairie zones are usually present, and isolated marginal pockets of fen zones occasionally occur. Ponds or lakes of this class are illustrated in plates 13 to 23.

Class V-permanent ponds and lakes.

The permanent-open-water zone dominates the deepest part of the wetland area. Peripheral deepmarsh, shallow-marsh, wet-meadow, and low-prairie zones are often present, and isolated marginal pockets of fen zone occasionally occur. Permanent lakes are illustrated in plates 24 to 26.

Class VI-alkali ponds and lakes.

The intermittent-alkali zone dominates the deepest part of the wetland area. Peripheral shallow-marsh, wet-meadow, and low-prairie zones are usually present. A deep-marsh zone is normally absent except occasionally for isolated patches near marginal seepage areas. A few isolated pockets of fen zone are normally present along the margins. Alkali lakes are illustrated in plates 27 and 28.

Class VII-fen (alkaline bog) ponds.

The fen zone dominates the deepest part of the wetland area. Peripheral wet-meadow and low-prairie zones are often present. The central part of a large fen is illustrated in plate 29.

Illustrations of the spatial relations of vegetational zones in the major classes of ponds and lakes are shown in figure 2. Normally, wetland classes are easily distinguished in the field. Occasionally, a pond or lake intermediate

between two classes will be encountered in which the deepest part of the wetland area is occupied by a mixture of species characteristic of two different zones (plates 10 and 11). In such a case the class designation would depend on which characteristic species group represents more than 50 percent of the vegetational growth in the deeper central area.

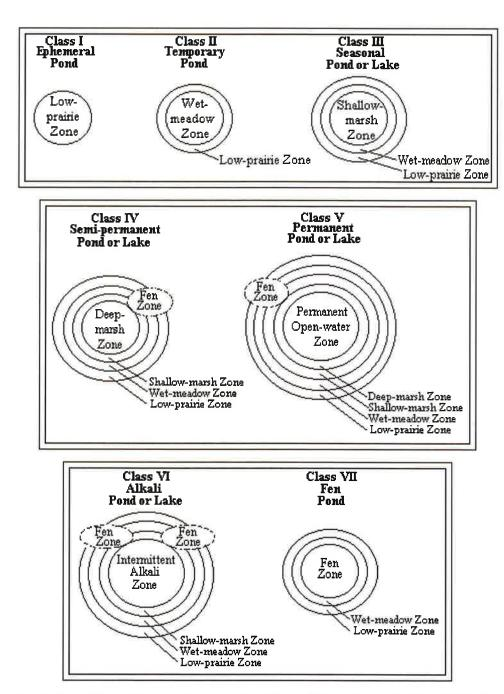


Figure 2. Spatial relation of vegetational zones in major classes of natural ponds and lakes.

During extended periods of abnormal water conditions, certain ponds and lakes may shift from one class to another. For example, in Stutsman County, N. Dak., in 1966, many shallow-marsh species, responding to extremely high water levels, invaded typical wet- meadow zones. During this period, some wetlands were transformed from temporary (Class II) to seasonal (Class III) ponds. Conversely, extreme drought in 1961 allowed wet-meadow vegetation to become established in many zones formerly dominated by shallow-marsh species, converting these wetlands from seasonal (Class III) to temporary (Class II) ponds. Immediately after the transition from one class to another, there may be a temporary reversal in the usual spatial relations of vegetational zones. For instance, stands of shallow-marsh emergents may develop in the deeper parts of a pond formerly occupied by the deep-marsh open-water phase, while surrounding bands of deep-marsh emergents may persist for a time in shallower water (plate 12).

Seasonal (Class III) and semipermanent (Class IV) ponds and lakes are the predominant wetlands in terms of total

acreage throughout the glaciated prairie region. Large numbers of ephemeral ponds (Class I) and temporary ponds (Class II) are present, but their total acreage is somewhat less. Permanent and alkali ponds and lakes (Classes V and VI), although often quite large individually, are few in number and therefore only of secondary significance. Fen ponds (Class VII) are usually small and quite local in occurrence.



APPENDIX F

Aquatic Communities and Water and Sediment Quality



14510 1 1. 04	pporting Environmental	variables c	Air	Cloud	olootoa i oliao					Profile	Water	Dissolved	Specific			
Waterbody	Station Code	Data			Precipitation	Wind	Wind	Secchi						ъU	Comments	
• • alei bouy	Station Code	Date	Temperature	Cover	Type	Direction	Rate	Depth		Depth	Temperature	Oxygen	Conductivity	рН	Comments	
			(°C)	(%)				(m)	(m)	(m)	(°C)	(mg/L)	(µS/cm)	0.0		
										0.2	22.3	11.3	861	9.0	water sample and duplicate.	
										0.5	22.2	11.0	861	9.0	sediment sample and duplicate.	
	COS-2002-WQ01-U11	_								0.7	22.2	10.8	862	9.0		
2002		4-Aug-11	22	<25%	none	north	light	1.4	1.8	1.0	22.2	10.6	862	9.0		
										1.3	22.0	10.0	864	9.0		
										1.5	22.0	9.7	864	9.0		
										1.7	21.9	2.5	866	8.7		
										0.2	22.5	9.1	1693	8.7		
2015	COS-2015-WQ01-U11	4-Aug-11	26	<25%	none	north-west	light	1.25	1.25	0.5	21.9	8.8	1696	8.7		
2013	CO3-2015-WQ01-011	4-Aug-11	20	<23/0	none	Hortin-west	ligiti	1.23	1.23	8.0	21.4	7.6	1699	8.7		
										1.0	21.2	6.0	1699	8.7		
										0.2	19.4	4.9	2879	8.5	water and sediment samples.	
0040	000 0040 W004 1144	4 0 44	04	050/			Park 4	4.0		0.5	19.4	4.5	2879	8.4		
2018	COS-2018-WQ01-U11	4-Aug-11	21	<25%	none	north	light	1.0	1.4	0.8	19.2	2.3	2890	8.1		
										1.1	17.2	0.3	3578	7.1		
										0.2	21.9	11.0	1629	8.7	water and sediment samples.	
							light	0.7		0.5	21.9	10.3	1629	8.8	Water and coament campies.	
										0.8	21.9	10.7	1630	8.8		
2024	COS-2024-WQ01-U11	4-Aug-11	21	<25%	none	north			1.9	1.0	21.8	10.7	1631	8.8		
2024		4-Aug-11	21	<25/0	none	Horar				1.3	21.8	10.3	1631	8.8		
										1.5	21.7	9.7	1633	8.8		
										1.5	21.7	8.3	1644	8.6		
0004	COS-2034-WQ01-U11	4-Aug-11	40	050/	none	north	light	1.0	1.0	0.2	21.5	6.6	1722	8.4	water sample.	
2034			19	<25%						0.6	21.5	6.6	1723	8.4		
										0.7	21.5	6.7	1722	8.4		
	COS-2075a-WQ01-U11	3-Aug-11		<25%	none	north	light	0.75	2.0	0.2	25.2	17.0	1206	9.7	water and sediment samples.	
2075a			27							0.6	21.9	17.4	1201	9.8		
20704										1.0	21.2	11.4	1198	9.7		
										1.5	20.1	2.7	1209	9.5		
							light			0.2	24.7	12.3	1528	9.1		
		3-Aug-11								0.5	21.1	8.9	1554	9.0		
2075b	COS-2075b-WQ01-U11		27	<25%	none	north		1.6	1.6	0.6	20.5	7.7	1559	9.0		
										1.0	19.7	2.8	1575	8.8		
										1.2	19.2	1.6	1573	8.7		
0004	000 000 4 14/004 14/4	- 4 44	0.0	05 500/		.,	P 1.4	0.05		0.2	19.5	4.8	1481	8.9	water sample.	
2084	COS-2084-WQ01-U11	5-Aug-11	30	25-50%	none	north	light	0.25	0.7	0.5	18.7	3.5	1522	8.7		
										0.2	21.4	10.5	660	10.0	water and sediment samples.	
										0.5	21.3	10.2	659	10.0	water and ocument campioe.	
		5-Aug-11					1				0.8	21.3	10.0	659	10.0	
2121	COS-2121-WQ01-U11		23	25-50%	none	none	calm	1.6	1.6	1.0	21.2	9.4	659	10.0		
										1.2	21.2	8.8	660	10.0		
										1.5	20.8	5.1	669	9.8		
										0.2	21.4	11.8	739	9.4	+	
												11.8		9.4	+	
										0.3	21.4		739		+	
0400	COC 2422 MO24 144	E A 4.4	40	OF FOO!	,	,,,,,,	- ماد-	4.0	4.0	0.5	21.4	11.6	738	9.5	+	
2122	COS-2122-WQ01-U11	5-Aug-11	19	25-50%	none	none	calm	1.8	1.8	0.8	21.4	11.4	738	9.5		
					1					1.0	21.4	11.1	738	9.5		
										1.2	21.3	9.8	744	9.4		
										1.5	20.4	4.6	777	9.2		
								[0.2	24.9	12.9	1434	8.6	water sample.	
										0.5	22.2	9.3	1435	8.5		
										0.8	21.7	7.8	1440	8.5		
2136	COS-2136-WQ01-U11	3-Aug-11	31	<25%	none	north	light	0.4	2.1	1.0	21.4	6.5	1440	8.5		
	000 2100 WQ01 011	_				110131	"grit			1.2	21.0	3.0	1451	8.4		
										1.5	20.7	0.4	1454	8.3		
		ļ				'	1			1.7	20.5	0.2	1454	8.3		

[°]C = degrees Celsius; % = percent; m = metre; mg/L = milligrams per litre; µS/cm = microSiemens per centimetre; Aug = August.

Golder Associates 1 of 1 Table F-2 Water Chemistry for Wetlands in the City of Saskatoon East Sector, August 2011

September 2011

Table F-2 Water Chemistry for Wetlands in the City of Saskatoon East Sector, August 2011 Description													
Parameter Name	Units		elines	Detection			Wetland 2024	Wetland 2034	Wetland 2075a				
		SSWQO ^(a)	CWQG ^(b)	Limits	n = 2 ^(c)	n = 1	n = 1	n = 1	n = 1	n = 1	n = 1	n = 1	n = 1
Conventional Parametres		easured)											
Dissolved oxygen	mg/L	-	-	-	11.3	4.9	11.0	6.6	17.0	4.8	10.5	12.9	
Water temperature	°C	-	-	-	22.3	19.4	21.9	21.5	25.2	19.5	21.4	24.9	-
pH	pH units	-	6.5-9.0	1	<u>9.0</u>	8.5	8.7	8.4	<u>9.7</u>	8.9	<u>10.0</u>	8.6	-
Specific conductivity	μS/cm	ı	-	-	861	2,879	1,629	1,722	1,206	1,481	660	1,434	-
Conventional Parametres	(Labora	tory-Measured	d)										
pН	pH units	ı	6.5-9.0	0.07	8.73/8.74	8.11	8.49	8.28	<u>9.68</u>	8.47	<u>9.72</u>	8.39	6
Phenolphthalein alkalinity	mg/L	-	-	1	25/26	<1	18	<1	82	16	74	7	<1
Specific conductivity	μS/cm	-	-	1	892/890	2,930	1,680	1,700	1,220	1,550	675	1,460	1
Total alkalinity	mg/L	-	-	1	255/253	241	368	339	220	352	204	313	<1
Total dissolved solids	mg/L	-	-	1	641/651	2,210	1,180	1,320	886	1,190	499	1,000	3
Total hardness	mg/L	-	-	1	435/456	1,030	624	695	440	787	335	536	<1
Total suspended solids	mg/L	-	_	1	4/4	2	10	2	16	3	1	11	<1
Nutrients					•	•	•					•	
Ammonia as nitrogen	mg/L	0.022 ^(d)	0.022 ^(d)	0.01	0.08/0.08	0.01	0.15	0.08	0.10	0.08	0.07	0.08	<0.01
Nitrate	mg/L	-	-	0.04	<0.04/<0.04	<0.04	<0.04	< 0.04	<0.04	<0.04	<0.04	<0.04	<0.04
Nitrite	mg/L	-	_	0.03	<0.03/<0.03	<0.03	<0.03	<0.03	<0.03	<0.03	<0.03	<0.03	< 0.03
Organic carbon	mg/L	_	_	0.2	23/22	26	34	30	26	40	22	27	0.2
Organic carbon, dissolved	mg/L	-	_	0.2	22/24	26	32	30	24	39	21	25	<0.2
Ortho-phosphate as P	mg/L	-	_	0.01	0.78/0.78	<0.01	0.92	0.81	0.24	2	0.16	0.76	<0.01
Total Kjeldahl nitrogen	mg/L	_	_	0.05	2.1/2.1	1.4	3.9	1.9	3.1	1.7	1.7	1.9	< 0.05
Major lons	mg/L	-	_	0.00	£. 1/£. 1	1.7	0.0	1.0	0.1	1.7	1.7	1.0	-0.00
Bicarbonate	mg/L	-	_	1	250/245	294	405	414	68	390	68	365	<1
Calcium	mg/L	-	_	0.1	74/74	111	100	109	66	111	60	98	<0.1
Carbonate	mg/L	-	_	1	30/31	<1	22	<1	98	19	89	8	<1
Chloride	mg/L	-	_	0.1	17/16	222	168	117	152	33	17	177	<0.1
Fluoride	mg/L	-	0.12	0.01	0.1/0.1	0.13	0.16	0.13	0.17	0.11	0.16	0.17	<0.01
Hydroxide	mg/L	-	0.12	1	<1/<1	<u>0.13</u> <1	<u>0.10</u> <1	<u>0.13</u> <1	<u>0.17</u> <1	<1	<u>0.10</u> <1	<u>0.17</u> <1	<1
		-	_	0.1	61/66	184	91	103	67	124	45	71	<0.1
Magnesium Potassium	mg/L mg/L	-	-	0.1	28/28	15	28	27	26	34	27	25	<0.1
		-		0.1	2.2/2.2	0.6	9.7	8.4	2.2	3	0.16	6.1	0.08
Silicon, soluble	mg/L	-	-		2.2/2.2	0.59	9.6		2.1				0.09
Silicon, soluble, dissolved	mg/L	-	-	0.01	32/32	327		8.3 136		3 67	0.16	6 119	
Sodium	mg/L	-	-	0.1			146	500	111 260		21		<0.1
Sulfate	mg/L	-	-	0.2	230/240	1,170	340			540	180	250	<0.2
Sum of ions	mg/L	-	-	ı	722/732	2,320	1,300	1,410	848	1,320	507	1,110	<1
Metals (Total and Dissolve		o 4(e)	0 4(e)	0.0005	0.0045/0.000	-0.0005	1 0.4	-0.0005	0.004	0.0000	0.0004	0.075	-0.0005
Aluminum	mg/L	0.1 ^(e)	0.1 ^(e)	0.0005	0.0015/0.002	<0.0005	0.1	<0.0005	0.034	0.0022	0.0034	0.075	<0.0005
Aluminum, dissolved	mg/L	-	-	0.0005	0.0009/0.0008	<0.0005	0.024	0.0009	0.0058	0.0018	0.001	0.026	0.0006
Antimony	mg/L	-	-	0.0002	0.0002/0.0002	0.0002	0.0004	0.0002	0.0004	0.0004	0.0003	0.0003	<0.0002
Antimony, dissolved	mg/L		-	0.0002	0.0002/0.0002	0.0002	0.0004	<0.0002	0.0003	0.0004	0.0003	<0.0002	<0.0002
Arsenic	μg/L	5	5	0.1	6.2/6.4	4.6	<u>13</u>	7.6	<u>17</u>	<u>11</u>	9	8.6	<0.1
Arsenic, dissolved	μg/L	-	-	0.1	6.3/6.1	4.7	14	7.8	17	11	9.2	8.7	<0.1
Barium	mg/L	-	-	0.0005	0.11/0.11	0.038	0.093	0.062	0.11	0.2	0.035	0.12	<0.0005
Barium, dissolved	mg/L	-	-	0.0005	0.11/0.11	0.038	0.091	0.063	0.11	0.17	0.034	0.11	<0.0005
Beryllium	mg/L	-	-	0.0001	<0.0001/<0.0001	<0.0001	<0.0001	<0.0001	<0.0001	<0.0001	<0.0001	<0.0001	<0.0001
Beryllium, dissolved	mg/L	-	-	0.0001	<0.0001/<0.0001	<0.0001	<0.0001	<0.0001	<0.0001	<0.0001	<0.0001	<0.0001	<0.0001
Boron	mg/L	-	-	0.01	<0.01/<0.01	0.13	0.06	0.03	0.06	0.03	0.04	<0.01	<0.01
Boron, dissolved	mg/L	-	-	0.01	<0.01/<0.01	0.15	0.07	0.03	0.07	0.03	0.04	0.01	<0.01
Cadmium	mg/L	0.00010 ^(f)	0.000094 ^(g)	0.00001	0.00001/0.00003	0.00001	0.00001	<0.00001	0.00003	0.00002	0.00003	0.00001	<0.00001
Cadmium, dissolved	mg/L	-	-	0.00001	0.00001/<0.00001	0.00002	0.00001	<0.00001	0.00005	<0.00001	0.00001	<0.00001	<0.00001
Chromium	mg/L	-	0.0010/0.0089 ^(h)	0.0005	<0.0005/<0.0005	< 0.0005	<0.0005	<0.0005	<0.0005	<0.0005	<0.0005	<0.0005	<0.0005
Chromium, dissolved	mg/L	-	-	0.0005	<0.0005/<0.0005		<0.0005	<0.0005	<0.0005	<0.0005	<0.0005	<0.0005	<0.0005
Cobalt	mg/L	-	_	0.0001	0.0003/0.0003	0.0001	0.0004	0.0002	0.0007	0.0004	0.0003	0.0004	<0.0001
Cobalt, dissolved	mg/L	-	_	0.0001	0.0003/0.0003	<0.0001	0.0004	0.0002	0.0006	0.0004	0.0003	0.0002	<0.0001
,		0.004 ⁽ⁱ⁾	0.00664 ^(j)	0.0001	0.0002/0.0002	<0.0001	<0.0004	<0.0002	0.0009	<0.0004	0.0003	0.0002	<0.0001
Copper	mg/L	0.004	0.00004	0.0002	0.0002/0.0002	<u>\0.0002</u>	<u> </u>	<u> </u>	0.0009	<u>\0.0002</u>	0.0003	0.0002	<u> </u>

Golder Associates 1 of 2

Parameter Name	Units	Guid	elines	Detection	Wetland 2002	Wetland 2018	Wetland 2024	Wetland 2034	Wetland 2075a	Wetland 2084	Wetland 2121	Wetland 2136	Field Blank
Parameter name	Units	SSWQO ^(a)	CWQG ^(b)	Limits	n = 2 ^(c)	n = 1	n = 1	n = 1	n = 1	n = 1	n = 1	n = 1	n = 1
Copper, dissolved	mg/L	-	-	0.0002	<0.0002/<0.00002	<0.0002	<0.0002	<0.0002	0.0007	<0.0002	0.0002	<0.0002	<0.0002
Iron	mg/L	0.3	0.3	0.0005	0.021/0.021	0.027	0.11	0.0078	0.051	0.099	0.006	0.13	<0.0005
Iron, dissolved	mg/L	-	-	0.0005	0.0059/0.0059	0.011	0.037	0.021	0.008	0.03	0.0021	0.075	<0.0005
Lead	mg/L	0.007 ^(k)	0.01483 ^(l)	0.0001	<0.0001/<0.0001	<0.0001	0.0001	<0.0001	0.0001	<0.0001	<0.0001	<0.0001	0.0003
Lead, dissolved	mg/L	-	-	0.0001	<0.0001/<0.0001	<0.0001	<0.0001	<0.0001	<0.0001	<0.0001	<0.0001	<0.0001	0.0002
Manganese	mg/L	-	-	0.0005	0.052/0.052	0.37	0.83	0.2	0.069	1.78	0.014	0.35	<0.0005
Manganese, dissolved	mg/L	-	-	0.0005	0.038/0.037	0.35	0.81	0.28	0.03	1.69	0.0092	0.35	0.0006
Mercury	μg/L	0.026 ^(m)	0.026 ⁽ⁿ⁾	0.02	<0.02/<0.02	<0.02	<0.02	<0.02	<0.02	<0.02	<0.02	<0.02	<0.02
Molybdenum	mg/L	-	0.073	0.0001	0.0006/0.0006	0.0002	0.0002	0.0002	0.0019	0.0002	0.0005	0.0009	<0.0001
Molybdenum, dissolved	mg/L	-	-	0.0001	0.0005/0.0005	0.0001	0.0003	0.0003	0.0016	0.0002	0.0005	0.0007	<0.0001
Nickel	mg/L	0.150 ^(o)	0.23954 ^(p)	0.0001	0.0017/0.0017	0.0012	0.0021	0.0017	0.0026	0.0023	0.0019	0.0022	<0.0001
Nickel, dissolved	mg/L	-	-	0.0001	0.0014/0.0014	0.0012	0.002	0.0017	0.0022	0.0021	0.0015	0.002	<0.0001
Selenium	mg/L	0.001	0.001	0.0001	0.0003/0.0003	0.0002	0.0002	0.0004	0.0005	<u>0.001</u>	0.0005	0.0004	<0.0001
Selenium, dissolved	mg/L	-	-	0.0001	0.0003/0.0004	0.0002	0.0003	0.0004	0.0004	0.001	0.0003	0.0004	<0.0001
Silver	mg/L	0.0001	0.0001	0.00005	<0.00005/<0.00005	<0.00005	<0.00005	<0.00005	<0.00005	<0.00005	<0.00005	<0.00005	<0.00005
Silver, dissolved	mg/L	-	-	0.00005	<0.00005/<0.00005	<0.00005	<0.00005	<0.00005	<0.00005	<0.00005	<0.00005	<0.00005	<0.00005
Strontium	mg/L	-	-	0.0005	0.43/0.43	1.34	0.82	0.86	0.49	0.69	0.36	0.63	<0.0005
Strontium, dissolved	mg/L	-	-	0.0005	0.41/0.42	1.39	0.86	0.9	0.47	0.67	0.37	0.62	<0.0005
Thallium	mg/L	-	0.0008	0.0002	<0.0002/<0.0002	<0.0002	<0.0002	<0.0002	<0.0002	<0.0002	<0.0002	<0.0002	<0.0002
Thallium, dissolved	mg/L	-	-	0.0002	<0.0002/<0.0002	<0.0002	<0.0002	<0.0002	<0.0002	<0.0002	<0.0002	<0.0002	<0.0002
Tin	mg/L	-	-	0.0001	<0.0001/<0.0001	<0.0001	<0.0001	0.0002	<0.0001	<0.0001	<0.0001	0.0024	<0.0001
Tin, dissolved	mg/L	-	-	0.0001	0.0004/0.0005	0.0007	0.0003	<0.0001	0.0016	0.0006	0.0002	<0.0001	0.0007
Titanium	mg/L	-	-	0.0002	0.0003/0.0004	<0.0002	0.0042	0.0002	0.0035	0.001	0.0002	0.0022	<0.0002
Titanium, dissolved	mg/L	-	-	0.0002	<0.0002/<0.0002	<0.0002	0.0014	0.0002	0.0003	0.0008	<0.0002	0.0008	<0.0002
Uranium	μg/L	15	15	0.1	3.9/3.9	1.6	8.0	1.3	4.9	1.4	2.9	2.3	<0.1
Uranium, dissolved	μg/L	-	-	0.1	2.8/2.9	1.8	1.7	1	3.3	1.2	3	1.3	<0.1
Vanadium	mg/L	-	-	0.0001	0.0013/0.0013	0.0002	0.0016	<0.0001	0.004	0.0006	0.0026	0.0014	<0.0001
Vanadium, dissolved	mg/L	-	-	0.0001	0.0012/0.0012	0.0002	0.0016	0.0003	0.0036	0.0006	0.0024	0.0013	<0.0001
Zinc	mg/L	0.03	0.03	0.0005	0.0015/0.0015	0.0006	0.0011	0.0006	0.0016	0.0025	<0.0005	0.001	<0.0005
Zinc, dissolved	mg/L	-	-	0.0005	0.0008/0.0007	<0.0005	0.0006	<0.0005	<0.0005	0.0008	<0.0005	0.0006	0.001
Others	· -				_								
Chlorophyll a	μg/L	-	-	0.1	46/47.2	5.7	186	5.3	23.5	13	2.8	39.7	<0.1

Notes: Values that are equal to or exceed the SSWQO are **bolded**. Values that are equal to or exceed the CWQG are <u>underlined</u>. Non-detect values that are higher than one or more guideline are *italized*.

- (a) = Saskatchewan Environment's (2006) Saskatchewan Surface Water Quality Objectives (SSWQO).
- (b) = Canadian Council of Ministers of the Environment's (CCME) Canadian Water Quality Guidelines (CWQG) for the protection of aquatic life -freshwater (CCME 2007).
- (c) = second entry represents value of duplicate sample.
- (d) = The guidelines for ammonia are dependent on temperature and pH; therefore, the guideline for each station was calculated and the lowest overall value was used for screening.
- (e) = The guidelines for aluminum are pH-dependent; the guideline is 0.1 mg/L at pH≥6.5. Field pH values were used in the screening.
- (f) = The guidelines for cadmium are hardness-dependent; at hardnesses greater than 194 mg/L as CaCO 3, the guideline is 0.00010 mg/L.
- (g) = The guidelines for cadmium are hardness-dependent; therefore, the guideline for each station was calculated using the equation 10 σουμος τοιματισερήσενα with the guideline in μg/L; the lowest overall value was used for screening. The value presented is based on a hardness of 335 mg/L.
- (h) = The guidelines for chromium are speciation-dependent; the guideline is 0.0089 mg/L for trivalent chromium and 0.0010 mg/L for hexavalent chromium.
- (i) = The guidelines for copper are hardness-dependent; at hardnesses greater than 180 mg/L (very hard) as CaCO 3, the guideline is 0.004 mg/L.
- (j) = The guidelines for copper are hardness-dependent; therefore, the guideline for each station was calculated using the equation e $^{0.8545[ln(hardness)]-1.465}$ * 0.2 with the guideline in μ g/L; the lowest overall value was used for screening. The value presented is based on a hardness of 335 mg/L.
- (k) = The guidelines for lead are hardness-dependent; at hardnesses greater than 180 mg/L (very hard) as CaCO₃, the guideline is 0.007 mg/L
- (I) = The guidelines for lead are hardness-dependent; therefore, the guideline for each station was calculated using the equation $e^{1.273[ln(hardness)]-4.705}$ with the guideline in $\mu g/L$; the lowest overall value was used for screening. The value presented is based on a hardness of 335 mg/L.
- (m) = Mercury objective is for inorganic mercury only.
- (n) = Mercury guidelines differ depending on mercury type: inorganic mercury = $0.026 \mu g/L$; methylmercury = $0.004 \mu g/L$.
- (o) = The guidelines for nickel are hardness-dependent; at hardnesses greater than 180 mg/L (very hard) as CaCO 3, the guideline is 0.150 mg/L.
- (p) = The guidelines for nickel are hardness-dependent; therefore, the guideline for each station was calculated using the equation e $^{0.76[\ln(\text{hardness})]+1.06}$ with the guideline in μ g/L; the lowest overall value was used for screening. The value presented is based on a hardness of 335 mg/L.
- mg/L = milligrams per litre; $^{\circ}C = degrees Celsius; \mu g/L = micrograms per litre; \mu S/cm = microSiemens per centimetre; < = less than; <math>\geq$ = greater than or equal to; = not applicable or not collected; CaCO₃ = calcium carbonate.

Golder Associates 2 of 2

Table F-3 Sediment Chemistry for Wetlands in the City of Saskatoon East Sector, August 2011

Parameter Name	Units	CCME Sedime	nt Quality Guidelines	Detection	Wetland 2002	Wetland 2018	Wetland 2024	Wetland 2075a	Wetland 2121
Parameter Name	Units	ISQG ^(a)	PEL ^(b)	Limit	n = 2 ^(c)	n = 1	n = 1	n = 1	n = 1
Physical Properties			-						
oss on Ignition	%	-	-	1	18/17	11	15	15	9
% Moisture	%	-	-	0.1	72.4/71.6	68.1	69.5	61.7	66.7
Nutrients			-						
Total Nitrogen	%	=	-	0.02	0.796/0.818	0.442	0.612	0.674	0.322
Phosphorus (P)	mg/kg dw	-	-	50	651/660	587	744	682	549
Total Phosphorus	mg/kg dw	-	-	50	669/691	591	779	722	583
Total Organic Carbon	%	-	-	0.1	7.72/8.08	5.07	5.54	6.51	3.15
Inorganic Carbon	%	-	-	0.1	0.39/0.33	1.88	0.53	0.36	0.34
CaCO ₃ Equivalent	%	-	-	0.7	3.23/2.74	15.7	4.42	2.99	2.82
Total Carbon by Combustion	%	-	-	0.1	8.1/8.4	6.9	6.1	6.9	3.5
Major Ions	•		•		•	•		•	•
Calcium (Ca)	mg/kg dw	-	-	100	13,900/12,200	37,600	17,900	13,000	12,700
Magnesium (Mg)	mg/kg dw	-	-	100	5,250/5,080	13,200	7,450	6,860	4,580
Potassium (K)	mg/kg dw	-	-	100	3,640/3,600	2,000	4,430	3,980	2,970
Sodium (Na)	mg/kg dw	-	-	100	220/200	1,460	650	500	200
Metals and Metalloids			•		•			•	•
Aluminum (AI)	mg/kg dw	-	-	50	9,890/9,570	7,850	13,700	12,300	8,250
Antimony (Sb)	mg/kg dw	-	-	0.1	0.37/0.36	0.33	0.32	0.47	0.24
Arsenic (As)	mg/kg dw	5.9	17.0	0.1	5.51/4.97	3.22	5.35	5.98	4.09
Barium (Ba)	mg/kg dw	-	-	1	172/164	165	198	171	127
Beryllium (Be)	mg/kg dw	-	-	0.5	0.55/0.53	<0.50	0.62	0.65	<0.50
Bismuth (Bi)	mg/kg dw	-	-	1	<1.0/<1.0	<1.0	<1.0	<1.0	<1.0
Cadmium (Cd)	mg/kg dw	0.6	3.5	0.1	0.49/0.50	0.30	0.47	0.47	0.31
Chromium (Cr)	mg/kg dw	37.3	90.0	0.5	17.8/17.3	26.1	27.4	21.1	17.6
Cobalt (Co)	mg/kg dw	-	-	1	6.3/5.8	5.6	7.2	7.7	5.2
Copper (Cu)	mg/kg dw	35.7	197	1	20.3/20.1	16.5	20.1	24.0	14.3
Iron (Fe)	mg/kg dw	-	-	50	15,200/14,400	15,000	18,200	19,000	13,600
Lead (Pb)	mg/kg dw	35.0	91.3	1	13.6/13.3	17.1	12.4	13.4	7.8
Lithium (Li)	mg/kg dw	-	-	1	9.2/8.4	11.7	14.4	14.4	8.4
Manganese (Mn)	mg/kg dw	-	-	1	321/291	414	397	256	336
Mercury (Hg)	mg/kg dw	0.17	0.486	0.005	0.0359/0.0390	0.0237	0.0267	0.0393	0.0237
Molybdenum (Mo)	mg/kg dw	-	-	1	<1.0/<1.0	1.8	<1.0	<1.0	<1.0
Nickel (Ni)	mg/kg dw	-	-	1	18.3/17.6	18.0	22	23.2	14.7
Selenium (Se)	mg/kg dw	-	-	0.2	0.71/0.69	0.49	0.49	0.74	0.4
Silver (Ag)	mg/kg dw	-	-	0.2	<0.20/<0.20	<0.20	<0.20	<0.20	<0.20
Strontium (Sr)	mg/kg dw	-	-	1	70.6/64.8	105	99.3	70.2	55.9
Thallium (Tl)	mg/kg dw	-	-	0.1	0.20/0.20	0.17	0.22	0.23	0.16
Tin (Sn)	mg/kg dw	-	-	2	<2.0/<2.0	<2.0	<2.0	<2.0	<2.0
Titanium (Ti)	mg/kg dw	-	-	5	50.2/51.1	69.5	57.7	57.8	59.9
Uranium (U)	mg/kg dw	-	-	0.1	2.28/2.22	5.57	2.70	2.74	1.30
Vanadium (V)	mg/kg dw	-	-	1	27.8/26.6	24.1	34.8	34.2	22.9
Zinc (Zn)	mg/kg dw	123	315	5	75.3/74.8	63.6	77.1	86.7	53.5

Notes: Values greater than or equal to ISQGs are **bolded**. Values greater than or equal to PELs are **bolded** and <u>underlined</u>.

Non-detect values that have detection limits that are greater than guidelines are *italized*.

CCME = Canadian Council of Ministers of the Environment; % = percentage; mg/kg dw = milligrams per kilogram based on dry weight of sample;< = less than; - not applicable. n = number of samples analyzed; CaCO₃ = calcium carbonate.

Golder Associates 1 of 1

⁽a) = ISQG = Interim Freshwater Sediment Quality Guidelines (CCME 2002).

⁽b) = PEL = Probable Effect Levels (CCME 2002).

⁽c) = second entry represents value of duplicate sample.



APPENDIX G

Heritage Resource Review





TOURISM, PARKS, CULTURE AND SPORT

ABOUT TOURISM, PARKS, CULTURE AND SPORT

Inquiry was made on August 3, 2011 at 12:45 PM
You are inquiring about the heritage sensitivity of the following land location:

Quarter-section: NE Section: 19 Township: 36 Range: 4 Meridian: 3

This quarter-section is **NOT** heritage sensitive.

It is not necessary to submit the project to the Heritage Conservation Branch for screening. These results can be printed for submission to other regulatory bodies (e.g. Saskatchewan Environment, Saskatchewan Industry and Resources). Please email arms@gov.sk.ca if you have any questions.

Inquiry was made on August 3, 2011 at 12:45 PM

Home / About TPCS / Heritage / Developers' Online Screening Tool / Land Locations Search

© 2011 Government of Saskatchewan. All rights reserved.

At Golder Associates we strive to be the most respected global group of companies specializing in ground engineering and environmental services. Employee owned since our formation in 1960, we have created a unique culture with pride in ownership, resulting in long-term organizational stability. Golder professionals take the time to build an understanding of client needs and of the specific environments in which they operate. We continue to expand our technical capabilities and have experienced steady growth with employees now operating from offices located throughout Africa, Asia, Australasia, Europe, North America and South America.

Africa + 27 11 254 4800
Asia + 852 2562 3658
Australasia + 61 3 8862 3500
Europe + 356 21 42 30 20
North America + 1 800 275 3281
South America + 55 21 3095 9500

solutions@golder.com www.golder.com

Golder Associates Ltd. 1721 8th Street East Saskatoon, Saskatchewan, Canada S7H 0T4 Canada

T: +1 (306) 665 7989

